

Plat Maps and/or CC&Rs

A complete list of our locations and contact information can be found at:

www.amerititle.com











VALLEY COUNTY, CASCADE, IDAHO 10130081 ASPEN RIDGE III 2007-01-12 02:50:34 No. of Pages: 1 Recorded for : RAY WOODS 9585 Idah BLAND GEREINRICH Situate in the NE1/4 of Section 10, T. 18 N., R. 3 E., B.M., City of McCall, Valley County, Idaho Fee: 11.00 No building or being and an industry and the premises 25.868 ACRES where such building or shelter is located shall be erected 85 UNITS until written approval is first obtained from the State Board HEALTH CERTIFICATE of Health, by its administrator or his delegate approving pions and specifications either for public water and/or sewage facilities or individual parcel water and/or sewage CS 1/16 facilities, per Idaho Code, Section 50-1324. found 1/2" rebor CP & F No. 198998 Sonitory restrictions as required by idaho Code, Title 50, Chapter 13 have been satisfied based This plat is subject to compliance with I.C. Section 50-1334. Kaitlyn Loop CP # F No. 27451 Dylyn Lote will be served by the McCos Municipal Water System. Lick Greek Meading Book 10, Page 34 This subdivision is subject to the provisions of Idoho Code Section 31-3805 regarding the delivery of irrigation water Timberlost IV. CP & F No. 198996 CP & F No. 198998 Book 5, Page 37 Section Corner 250 found brone coo found bross con Scale 1" = 500" upon obtaining building permits under the City's wastewater policy. Date: District Health Department, RESS Ô NOTES Nakes Property Record of Survey Inst. No. 30498 All property shown on this Pict are subject to the Master Declaration of Covenante and Conditions and Restrictions for Aspen Ridge, Recorded as Instrument No. 289339 ("Moster Declaration") and the Supplemental Declaratio Instrument No. 2005 (Nation Instrument No. 2005) (National Nation Instrument No. 2005) (National National Natio PHASE inc. and Aspen Ridge Phose III Association, Inc. documents, recorded as 2. All Common Area Parcels which are depicted on this Plot are dedicated for the No. 279772 use and enjoyment of the members of the Aspen Ridge Horneowners' Association, inc., together with their guests, invitees, and caseigns, subject to the terms, conditions, and reserved Declarant rights which are contained in the Moster Declaration and the Supplemental Declaration. 3. The developer plans to construct a Community Center on Common Area II, which, upon completion, will be owned and maintained by the Aspen Ridge Homeowners' Association, inc. SPRING MTN RANCHES All streets, street rights of way, drives, Emergency Accesses and all Utility Ecsements which are deploted on this Plat are dedicated for the use and enjoyment of the members of the Aspen Ridge Phone III Association, Inc., together with PHASE II quests, invitess, and assigns, subject to the terms, conditions, and reserved Declarent rights which are contained in the Master Declaration and the Supplemental Declaration; and, the Aspen Ridge Phase III Association is CP & F No. 199000 respondible for maintenance of the same pursuant to the Supplemental Wooley 5. The public shall not be excluded from use of the Private Streets shown on this plat. found 5/8 rebo The wetlands areas as identified on this Plat, whether existing or proposed, are subject to regulation by the Army Corpe of Engineers (ACOE). Any proposed change must be submitted to, reviewed and approved by the ACOE prior to work being done. inst. No. 289335 There are three types of Units depicted on this Pict. They are as follows: (a) 15 Sungatow Units — Units 1, 2, 3, 28-32, and 36-42; (b) 38 Townhoms Units — Units 4-27, and 43-58; and (c) 32 Condominium Units - Units 33-35, 57-62, 63-72, and 73-85, together with associated Garage Units. Townhome Units cannot be soid separately from the adjoining Townhome Unit
(i.e. Units on both sides of a Common Woll Line) until both adjoining Townhome Units Nokes Property are constructed. McCail City Code Section 9.2.095 shall specifically not apply to rollify the Townhome Units or this Plot with regard to Townhome Units If a building permit is not obtained within 3 years. 9. Parking shall be permitted within the Street right-of-way for Dragonity Loop, but shall be \$1/18 placed outside the paved traveled way for the street. See the Supplement S1/18 Corner CS 1/16 Corner Found 5/8" repor Found 5/8" rebor for parking requirements. Found 5/8" rebox 10. All setbocks shall be according to the setbocks specified in the McCall City Code, as snacted on Morch 16, 2006, with the following clarifications/exceptions: (a) The reor yard setbock for Units 29, 30, and 31 shall be 10 fault (b) The side yard setbock for Nokee Property CP & F No. 199007 Nakes Property CP & F No. 199001 CP & f No. 198999 Record of Survey Record of Survey host No. 304981 oil skips except the Common Wolf Lines for Units 43-56 shall be 5 feet; (c) For all Ingl. No. 304981 Book 9, Page 34 Common Wall Lines on Townhome Units, the Common Wall setback what he zero; (d) The setback from Progenty Loop right-of-way for thirt 46 sholl be 15 feet (e) The side yard and rear yard setbacks on Porceis A. B. C and D-2 sholl be 10 feet; (f) The setbacks on Porceis A. B. C and S-2 from Syring Mountain Boudeword right-of-way; the Brogonty Loop right-of-way, the Aspen Ridge Lane right-of-way and the Peninsula Place right-of-way shall be 20 feet; and, (g) The side year and rear year celebacks on Proceib C-1 shall be 25 feet, and the setback from Drogonfy Loop for Porceib D-1 shall Common Wall Lines on Townhome Units, the Common Wall estback shall be zero; (d) CP & F No. 106105 CP & F No. 189005 CP & F No. 106108 Section Corner found brass cap Section Corner 1/4 Corner found bross con 11. Groundwater levels may be seasonally within 6" of the existing surface in some areas of this found bross cap to the maintained high water level of the pand. The reference benchmark is elevation 5030.80 feet on the top of the concrete weir at the southwest outlet of the pand. Due to the fluctuotion in ground moter levels each year, there is no guarantee that this level will keep the cross space tree of water. If dewatering is necessary no groundwater shall be conveyed to the sonitory Sector Evotory. KERR SURVEYING, McCall, Idaho 2006

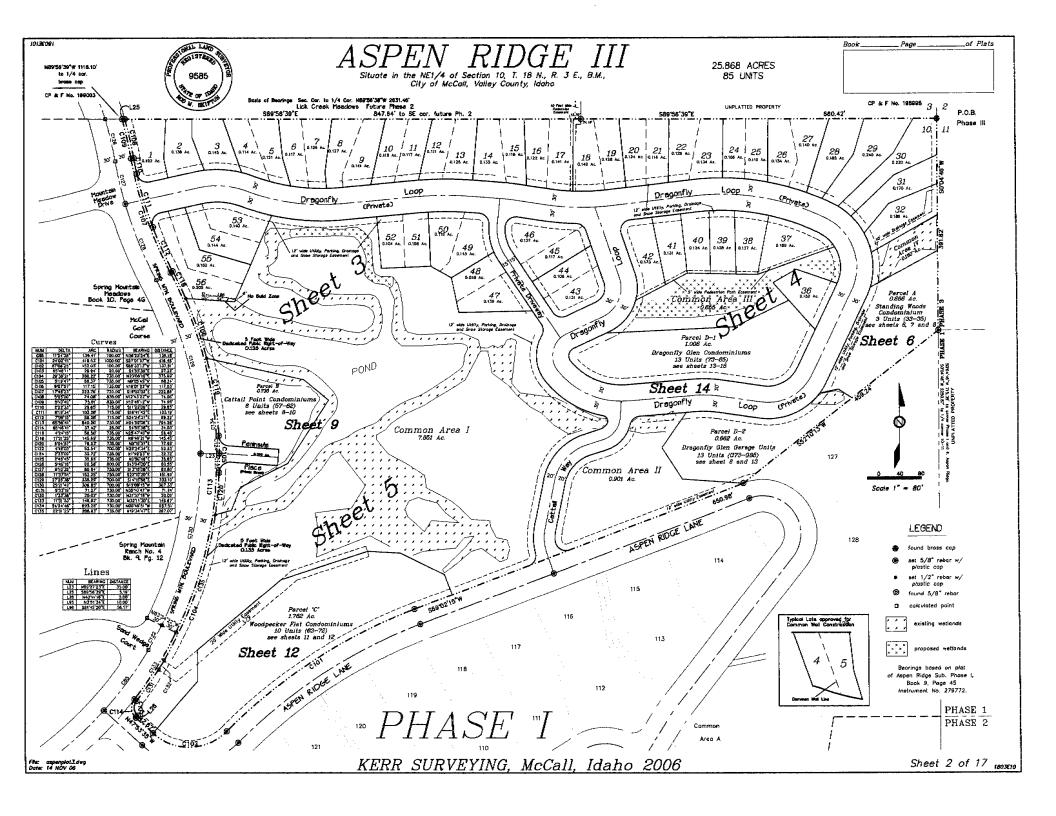
Instrument # 317487

317487

on the State of Idoha, Department of Environmental Quality (DEQ) approval of the design plane and execifications and the conditions imposed on the developer for continued satisfaction of the sonitary restrictions. Buyer is contioned that at the time of this approval, no drinking water or sewer/septic facilities were constructed. Building construction can be allowed with appropriate building parmits if drinking water or sewer facilities have since been constructed or if the developer is simultaneously constructing those facilities. If the developer falls to construct facilities or meet the other conditions of DEQ, then sonitory restrictions may be reimposed, in accordance with Section 50-1326, ideho Code, by the leavance of a certificate of disapproval. and no construction of any building or shelter requiring drinking water or sever/septic facilities

City of McCall (City) Resolution C6-08 established a new wastewater policy that controls the lasuence of sawar connection permits through their building permit process. As a result, Rithing sanitary restrictions is not a guarantee that sewer service will be provided to all lots in the approved project. Availability of individual sewer service connections is contingent

subdivision requiring special construction methods. The owner of each lot shall be responsible for placing the bottom of the grown space a minimum of 2 feet above elevation 5028.00 feet, which corresponds

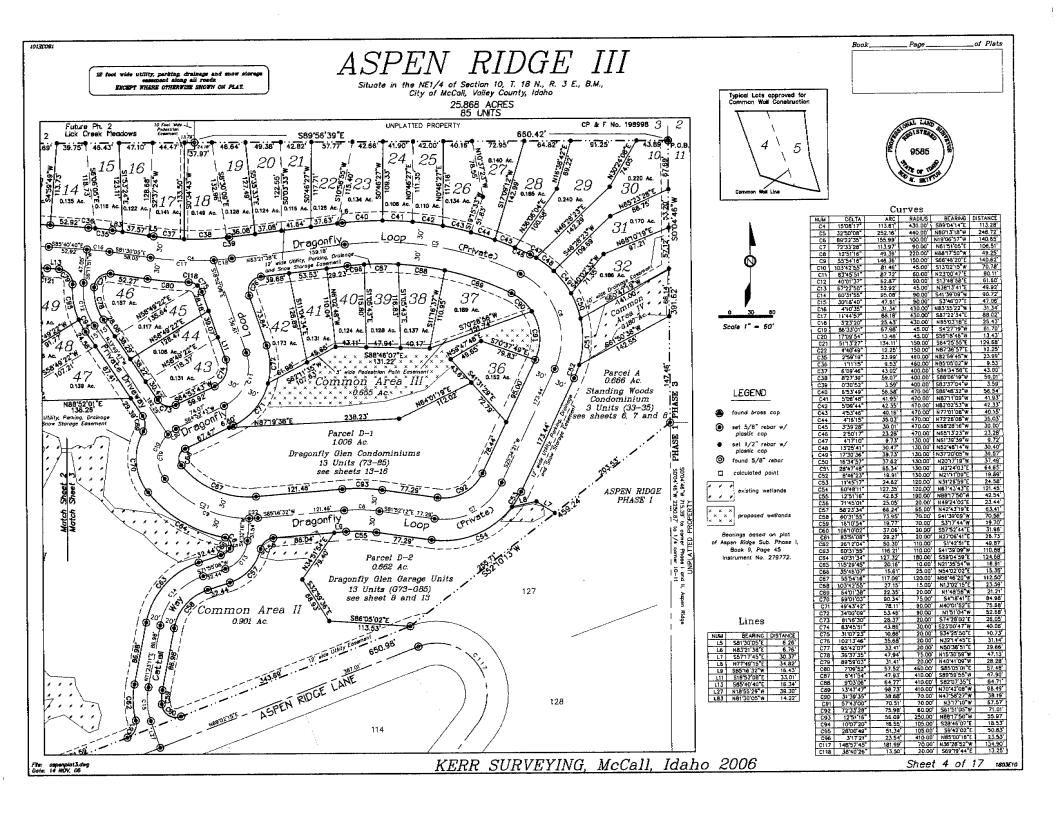


1013008 of Plats ASPEN RIDGE III N89'56'39"W 1118.10' Situate in the NET/4 of Section 10, T. 18 N., R. 3 E., B.M., to 1/4 cor. City of McCall, Valley County, Idaho bross cap 25.868 ACRES 85 UNITS CP & F No. 199003 12 foot wide utility, parking, drainage and snow Lick Creek Meadows Future Phase 2 S89"56'39"E 847.64' to SE cor. future Ph. 2 36.57 40.48 7 43.03 7 44.25 7 43.07 40.69 7 39.75 1 46.43 Typical Lats approved for Common Wall Construction 5 Mountain C18 S81'30'05 Mesdow Dragonfly N8442'36'E (Private) Scale 1" = 60" Curves 12' wide Utility, Parking, Drainag 105.69' 830.00' \$89'30'58"W 62.67' 90.00' \$13'48'58"E 31.34' 430.00' NB3'35'22"W S87"33"54"W LEGEND Spring Mountain Meadows SOUTE NAMEO Book 10, Page 46 set 1/2" rebor w/ C31 3'55'39" C32 0'58'41" C33 3'46'52" McCall plastic cop 12' wide Utilty, Parking, Drainage and Snaw Storage Easement Golf found 5/8" rebar Course colculated point 30' existing wetlands GREEN 123 POND proposed wet/onds 57.52' 134.19' 58.72' 66.93' 74.08' 34.42' 18.55' Bearings based on plat of Aspen Ridge Sub. Phase I. Book 9, Page 45 Cattail Point Condominiums instrument No. 279772. 6 Units (57-62) see sheets 8-10 Lines BEARING DISTANCE Common Area I 7.851 Ac. 17"AR"23" L13 \$85'40'40"E L17 N84'42'36' Match Sheet 2 TEE 301 Sheet 3 of 17

KERR SURVEYING, McCall, Idaho 2006

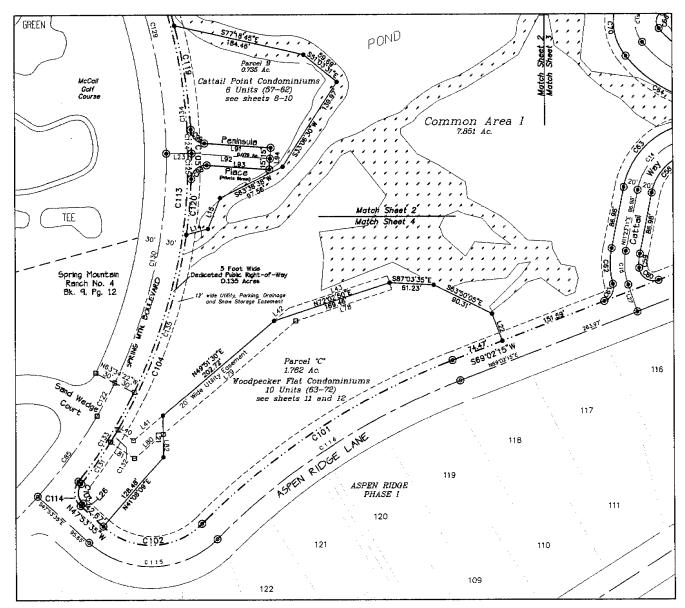
1803E10

File: aspenplat3.deg Date: 1 DEC 06



Situate in the NE1/4 of Section 10, T. 18 N., R. 3 E., B.M., City of McCall, Valley County, Idaho

25.868 ACRES 85 UNITS







LEGEND

- found bross cap
- set aluminum cap
- set 5/6" rebor w/
- set 1/2" rebor w/ plastic cap
- @ found 5/8" rebor
- colculated point
- existing wetlands



oronosed wellends

Beorings based on plat of Aspen Ridge Sub. Phase I, Book 9, Page 45 Instrument No. 279772.

Lines	
DE ADING	DISTANCE

NUM	DE ANTINO I	DISTINUED
L14	574'52'34"W	30.98
L15	N21'37'24"E	46.34
ર,21	NO.39,33,M	57.71
L22	S20'57'45'E	40.26
L23	N89'27'23 E	35.00
L26	S42"11'16"W	5.00
140	555 50 46 E	26.47
L43	N49'51'30"E	53.70
1,42	N49'51'30"E	26.4E
L43	N72'02'50"E	144.94
L78	N72'02'50 E	141.02
L79	N 49 51 30 E	241.76
LBO	M49'51'30"E	52.38
181	\$55 50 46 E	40.73
LB2	NO 38 33 W	31.79
L91	S86'03'39 E	92.70
L92	586 03 39 E	109.27
(93	\$86 03 39 E	67.36
194	N3'56'21"E	30 00

041 703					
NUM	DELTA	ARC	RADIUS	BEARING	DISTANCE
C10	103'42'55"	B1.46*	45.00	S1J 02 15 W	70.78
C14	50'31'55"	95.08	90.00	S41 39 09 W	90.72
CIS	3018'40"	47.61	90.00*	S3"46"09"E	47.06
C19	86'33'01"	67.98	45.00°	S4*27*19*W	61.70
C58	80'31'55"	73.95	70.00	N41'39'09"E	70.56
C59	16'10'54	19.77	70.00	N3"17"44"E	19.70
C60	106'10'02"	37.06	20.00	N57'52'44"W	31.98
C61	83'51'08"	29.27	20.00	N27'06'41"E	26.73
C82	2612'04"	50.30	110.00	S1'42'51"E	49.87
CB3	60'31'55"	116.21	110.00	S41'39'09'W	110.88
C64	40'31'34"	127.32	180.00	S59'04'59"E	124.6B
CSS	103'42'55"	27.15	15.00	M13'02'15"E	23.59
C70	69"01"03"	90.34	75.00	5418 41 £	84.96
CB5	11'24'38"	139.41	700.00	NJ6 25 54 E	139.18
CSB	91'42'14"	32.01	20.00*	S48 05 15 W	20.60
C99	82"58"00"	28.96"	20.00*	N44'34'39"W	26.50
C98	8914'28"	31.15	20.00	S46'31'17"W	28.10
C99	89'14'28"	31.15	20.00	N50'11'32"W	28.10
C101		419.53	1000.00	\$57'01'07"W	416.46
C102		152.03	100.00	S88'33'12"W	137.61
C103	85'46'11"	29.94	20,00	S4'55'39"E	27.22
C104	29'38'21"	380.22	735.00	N23'08'16"E	375.99*
C105	519'47"	58.37	735.00	ND 25 45 W	68.34
C113	65'56'41"	840.20	730.00	N4'59'06"E	794.5B
C114	85'46"11"	37, 42	25.00	54 55 38 €	34,03
C115	87'06'25"	197.64	130.00	NBB'33'12"E	179.15
C116	24'02'15"	406.95	970.00	557'01'07"W	403.97
£119		145.69	735.00	NB 45 21 W	145.45
C120	6'04'57"	78.Q3*	735.00	N5"16"37"E	77.99
C122	418 03	52.54	700.00	N26'34'34"E	52.53
C124	2'33'02"	32.72	735.00	N1'49'03"W	32.72
C125	2*46 45*	35.65	735.00	NO'50'46"E	35.65
C129		335.29	700.00	\$14"15"56"E	332.10
C130	25"21"42"	309.85	700.00	512'08'15"W	307.33
C131		71.26	735.00	N35'10'47"E	71.24
C132	1"33"38"	20.02	735.00	N31'37'18'€	20.D2'
C133	11'31'53"	145.92	730.00	N3211 30 E	146.57
C134	54"24"48"	693.28	730.00	N00 46 51 W	667.51
C135	22'31'23"	288.93	735.00*	N19"34"47"E	287.07

12 foot wide utility, perking drainage and anow storage easement along all roads.

EXCEPT WHERE OTHERWISE SHOWN ON PLAT.

Situate in the NE1/4 of Section 10, T. 18 N., R. 3 E., B.M., City of McCall, Valley County, Idaho

85 UNITS





0.170 Ac. 37 0.189 Ac. :≥ 0.04,46" 147.46' 3 S(0.152 Ac PHASE Dragonfly Parcel "A" 85 0.666 Acres cres ASPEN RIDGE PHASE I ទី

SITEPLAN OF PARCEL "A" STANDING WOODS CONDOMINIUMS UNITS 33-35

See Sheet 7 Floor Plans and Cross Sections UNITS 33-35 See Sheet 8 Three Bay Garage Typical UNITS G33-G35

NOTES

The Standing Woods Exclusive Common Area is owned by the owners of the Standing Woods Condominium Units as described in the Supplemental Declaration and pursuant to Section 55-1505(1)(c) of the Idaho Code.

A non-exclusive right of Ingress, egress, and support through the Standing Woods Exclusive Common Area is appurtenant to each Standing Woods Condomishum Unit, and the Standing Woods Exclusive Common Area is subject to such rights.

Each Standing Woods Condominium Unit Owner shall have the right to paint, repaint, tile, wax, paper or otherwise maintain, refinish and decorate the inner surfaces of the walls, ceilings, and floors, windows, and doors bounding their own Unit and the Interior thereof.

The physical boundaries of each Standing Woods Condominium Unit are described in the Supplemental Declaration.

By purchase of any Unit depicted on the Plat, the purchaser of such Unit grants to Declarant, and Declarant hereby reserves, the sole and unilateral right, without the further consent of the purchaser, to amend this plat, or take such other action as is deemed necessary, in the Declarant's sole discretion, to conform the boundaries of the Units as hown on this Plat to the Units "as built".

The side yard and rear yard setbacks on Parcets A, B, C and D-2 shall be 10 feet; The setbacks on Parcels A, B, C, and D-2 from Spring Mountain Boulevard right-of-way, the Dragonfly Loop right-of-way, the Aspen Ridge Lane right-of-way and the Peninsula Place right-of-way shall be 20 feet; The side yard and rear yard setbacks on Parcel D-1 shall be 5 feet, and the setback from Dragonfly Loop for Parcel D-1 shall be 15 feet.

18 foot wide utility, parking, drainage and snow storage ensemble blong all roads EXCEPT WHERE OFFICEWINE SHOWN ON PLAY. Condominium ties are to foundation corners.

Selbacks are determined from outermost building elements.

Lines					
NUM	BEARING	DISTANCE			
_L7	S5717 45 E	30.37			
L8	N77'49'15"E	34.82			
L28	S58'06'36"E	25.09			
L29	N42 44 02 W	22.00			
L30	N47'15'58"E	42.00			
LJE	S42'44'02"E	22.00			
L32	S47'15'58'W	42.00*			
L44	\$36 11 48 E	42.00			
L45	\$36 11 48 E	42.00			
166	\$7411'25"F	32.11			

	Curves					
	NUM	DELTA 1	ARC	RADIUS	BEARING	DISTANCE
	C6	89'22'35"	155.99	100.00	N19 05 57 W	140.65
	C43	4"53"46"	40.16	470.D0	N77'01'08"W	4D.15
- 1	C44	47615	35.03	470.00	N72'28'08"W	35.03
- 1	C45	3'39'28"	30.01	470.00	N68'28'16 W	30.00
	C+6	2 50 17	23.28	470.00	N6513'23"W	23.28
	C47	11710	9.73	130.00	N61'39'39"W	9.72
	C4B	13725'41"	30.47	130.00	N52'48'14 W	30.40
	C49	17'30'38"	39.73	t 30.00°	N37'20'05"W	39.57
	C50	16"34"57"	37.62	130.00	M201719 W	37.49
	C51	28'47'48	65.34	130.00	N2"24"03"E	64.65
	C5.2	8'46'23"	19.91	130.00°	N2111109 E	19.89
	C53	11'45'17"	24.62	120.00	N31"26"59"E	24.58
	C89	13'47'47"	98.73	410.DO'	N70 42 08 W	98.49
	C90	31'39'35"	38.66	70.00	N47'58'27'W	38.19
	C91	57'43'00"	70.51	70.00	N3'17'10'W	67.57

Curves



LEGEND

- set 5/8* rebar w/
- set 1/2" rebor w/
 plastic con
- 1 found 5/8" rebar



existing wetlands



proposed wetlands

Bearings based on plot of Aspen Ridge Sub. Phase I, Book 9, Page 45 Instrument No. 279772. 10130001

long A

⇔short

24'-0'

⇔short.

ASPEN RIDGE III

Situate in the NE1/4 of Section 10, T. 18 N., R. 3 E., B.M., City of McCall, Valley County, Idaho

→ long





FLOORPLANS AND CROSS SECTIONS PARCEL "A" STANDING WOODS CONDOMINIUMS UNITS 33-35

See Sheet 6 SITE PLAN STANDING WOODS CONDOMINIUMS

See Sheet 8 Floorplans and Cross Sections Three Bay Garage Typical



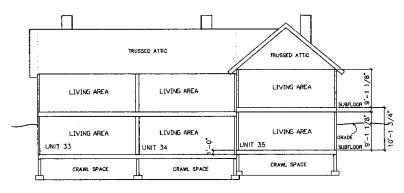
The Standing Woods Exclusive Common Area is owned by the owners of the Standing Woods Condominium Units as described in the Supplemented Declaration and pursuant to Section 55-1505(1/c) of the Idaho Code.

A non-exclusive right of ingress, agress, and support through the Standing Woods Exclusive Common Area is appurtenent to each Standing Woods Condominium Unit, and the Standing Woods Exclusive Common Area is subject to such rights.

Each Standing Woods Condominium Unit Owner shall have the right to paint, repaint, tile, wax, paper or otherwise maintain, refinish and decorate the inner surfaces of the walls, cellings, and flaors, windows, and doors bounding their own Unit and the interior thereof.

The physical boundaries of each Standing Woods Condominium Unit are described in the Supplemental Declaration.

By purchase of any Unit depicted on the Plot, the purchaser of such Unit grants to Declarant, and Declarant hereby reserves, the sale and unitated right, without the further consent of the purchaser, to arenad this plot, or take such other action as is deemed necessory, in the Declarant's sole secretian, to conform the boundaries of the Units above on this Plot to the Units "as built".



15'-0

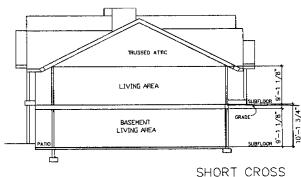
UNIT 35

UNIT 34

24'-0"

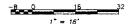
UPPER AND LOWER LEVELS

LONG CROSS



KERR SURVEYING, McCall, Idaho 2006

Sheet 7 of 17



Situate in the NE1/4 of Section 10, T. 18 N., R. 3 E., B.M., City of McCall, Valley County, Idaho

Floorplans and Cross Sections Two and Three Bay Garages
Parcels "A" and "D-2" Units G33-G35 and G73-G85 Standing Woods Condominiums Dragonfly Glen Condominiums

See Sheet 6 SITE PLAN STANDING WOODS CONDOMINIUMS

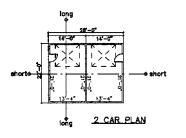
See Sheet 13 SITE PLAN DRAGONFLY GLEN CONDOMINIUMS

See Sheet 9 SITE PLAN CATTAIL POINT CONDOMINIUMS



Floorplans and Cross Sections Three Bay Garages Parcel "B" Units G57-G62 Cattail Point Condominiums

> Floor Plan Units G57-G59 Units G60-G62 are the Mirror Image of These Plans



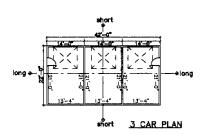
2 CAR SHORT

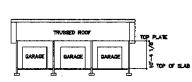
TOP PLATE

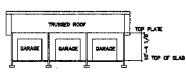
TRUSSED ROOF

GARAGE

2 CAR LONG







3 CAR LONG



STANDING WOODS NOTES

The Standing Woods Exclusive Common Area is arened by the armors of the Standing Woods Condominium tiality as described in the Supplemental Declaration and pursuant to Section 55-1505(1)(c) of the idaho Code.

A non-exclusive right of ingress, agress, and support through the Standing Woods Exclusive Common Area is oppurtenent to sech Standing Woods Condominium Unit, and the Standing Woods Exclusive Common Area is subject to such rights.

Each Standing Woods Condominium Unit Dense shall have the right to point, repaint, 15s, wax, paper or otherwise maintain, refinish and decorate the loner surfaces of the walls, assistings, and floors, windows, and doors bounding that own Unit and the interior thereof.

The physical boundaries of each Standing Woode Condominium Unit are described in the Supplemental Declaration.

By purchase of any lift! depicted on the Plat, the purchaser of such linit grants to beckeront, and Descirons hereby reserves, the sale and unitated right, without the further consent of the purchaser, to armed this plat, or take such other ortion or deemed necessary, in the Declarant's sole discretion, to conform the boundaries of the Units shown on this Pat to the Units of sole built.

DRAGONFLY GLEN NOTES

The Drogonity Glan Exclusive Common Area is owned by the owners of the Drogonity Glan Condominium Units as described in the Supplemental Declaration and pursuant to Section 55-1508(1)(c) of the Idaho Code.

A non-exclusive right of ingress, agrees, and support through the Dragonilly Blen Exclusive Comman Area is appurtunant to each Dragonilly Glen Condominium built, and the Dragonilly Glen Exclusive Common Area is subject to such rights.

Each Dragonity Gien Condominium Unit Owner shall have the right to paint, repatch, tile, wax, paper or otherwise mointain, refinish and decorate the inner surfaces of the walls, callings, and floors, sindows, and doors bounding their own Unit and the interfor thread.

The physical boundaries of each Dragonily Glen Condominium Unit are described in the Supplemental Declaration.

By purchase of any Unit depicted on the Plat, the purchaser of such Unit grants to Declarant, and Declarant hereby reserves, the sole and unitated right, without the Kirther consent of the purchaser, to amend this piot, or take such other action as dearned necessary, in the Declarant's sole discretion, to conform the boundaries of the Units shown on this Pot to the Units about a built'.

CATTAL POINT NOTES

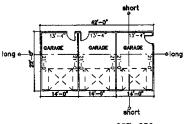
The Cottoli Point Exclusive Common Area is paned by the owners of the Cottoli Point Condominium Units as described in the Supplemental Declaration and pursuant to Section 55-1505(1)(c) of the Idaha Code.

A non-exclusive right of ingress, screen, and support through the Cottal Point Exclusive Common Area is appurtenant to each Cattoli Paint Condominium Unit, and the Cattoli Point Exclusive Common Area is subject to such rights.

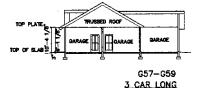
Each Cattob Point Condominium Unit Owner shall have the right to point, repaint, tile, wax, paper or otherwise maintain, refinish and decorate the inner surfaces of the wells, ceilings, and floors, windows, and doors bounding their own

The physical boundaries of each Cattali Point Condominium Unit are described in the Supplemental Declaration.

By purchase of any Unit depicted on the Plat, the purchaser of such Unit grants to Declarant, and Declarant hereby reserves, the sole and unliateral right, without the further consent of the purchaser, to amend this plat, or take such other action as dearned necessary, in the Declarant's sole discretion, to conform the boundaries of the Unite shows on this Plot to the Unite "on built".



G57-G59 3 CAR PLAN





3 CAR SHORT

30

McCall

Golf

Course

BOULEVARD

ΣN

SPRING

30'

30

ASPEN RIDGE III

Situate in the NE1/4 of Section 10, T. 18 N., R. 3 E., B.M., City of McCall, Valley County, Idaho

85 UNITS

Parcel "B"

0.735 Acres





SITEPLAN OF PARCEL "B"
CATTAIL POINT CONDOMINIUMS
UNITS 57-62

See Sheet 10 Floor Plans and Cross Sections UNITS 57-62 See Sheet 8 Three Bay Garage Typical UNITS G57~G62

NOTES

The Cattall Point Exclusive Common Area is owned by the owners of the Cattall Point Condominium (nilts as described in the Supplemental Declaration and pursuent to Section 55–150(f)(c) of the Idaho Code.


A non-exclusive right of ingress, egress, and support through the Cattall Point Exclusive Common Area is appurtenant to each Cattall Point Condominium Unit, and the Cattall Point Exclusive Common Area is subject to such rights.

Each Cattell Point Condominium Unit Owner shall have the right to paint, repaint, tile, wax, paper or otherwise maintain, refinish and decorate the inner surfaces of the walls, ceilings, and floors, windows, and doors bounding their own Unit and the Interfor thereof.

The physical boundaries of each Cattail Point Candominium Unit are described in the Supplemental Declaration.

By purchase of any Unit depicted on the Plat, the purchaser of such Unit grants to Declarant, and Declarant hereby reserves, the sole and unilateral right, without the further consent of the purchaser, to amend this plat, or take such other action as is desired necessary, in the Declarant's sole discretion, to conform the boundaries of the Units shown on this Plat to the Units "as bullit".

The side yard and rear yard setbacks on Porcells A, B, C and D-2 shall be 10 feet; The setbacks on Porcels A, B, C, and D-2 from Spring Mountain Boulevard right-of-way, the Dragonily Loop right-of-way, the Aspen Ridge Lane right-of-way and the Peninsula Place right-of-way shall be 20 feet; The side yard and rear yard estbacks on Parcel D-1 shall be 5 feet, and the setback from Dragonily Loop for Porcel D-1 shall be 15 feet.



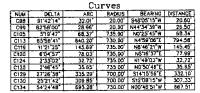
LEGEND

- set 5/8" rebar w/
 plastic cap
- set 1/2" rebar w/
- acalculated point



× × proposed wetlands

Bearings based on plat of Aspen Ridge Sub. Phose I, Book 9, Page 45 Instrument No. 279772.



Lines					
NUM		DISTANCE			
L14	S74'52'34"W	30.98			
115	\$21'37"24"W	46.34			
L23	NB9'27'23"E	35.00			
133	\$40 43 00 E	69.53			
L34	583'08'40 E	144.22			
135	N16'16'44"W				
L36	S03'40'32"#	42.00			
L37	S57'41'42"#	24.35			
L38	S03 10 32 W	22.00			
L39	S54'02'24"W	37.80			
L84	N48'45'30 E	33.39			
185	NO.00,00, E	22.00			
L86	N41'33'04 W	34.76			
LB7	S3'40'32'W	39.98			
L86	N80,00,00, M	42.00			
LB9	576'03'47"E	14.49			
L90	N8819'28"W	42.00			
191	\$86,03,39,€	92.70			
L92	\$86'D3'39*E	109.27			
L93	586 D3 39 E	87.36			
L94	N3 56 21 E	30.00			

18 feet wide utility, parking dreinage and mow storegeasement along all roads. EXCEPT WHERE OTHERWISE SHOWN ON PLAY. Condominium there are to foundation corners.

Setbacks are determined from outermost
building elements

File: aspendat3.dwg Date: 1 DEC 08

KERR SURVEYING, McCall, Idaho

5 Foot Wide Dedicated Public Right-of-Way

O.135 Acres

57

58 59 60 61

Place

2006

Sheet 9 of 17

Situate in the NE1/4 of Section 10, T. 18 N., R. 3 E., B.M., City of McCall, Valley County, Idaho

NOTES

The Cattall Point Exclusive Common Area is owned by the owners of the Cattall Point Condominium Units as described in the Supplemental Declaration and pursuant to Section 55-1505(1)(c) of the Idoho Code.

A non-exclusive right of ingress, egrass, and support through the Cattall Point Exclusive Common Area is appurtenant to each Cattall Point Condominium Unit, and the Cattall Point Exclusive Common Area is subject to such rights.

Each Cattoli Point Condominium Unit Owner shall have the right to point, repaint, tile, wax, paper or otherwise maintain, refinish and decorate the inner surfaces of the walls, ceilings, and floors, windows, and doors bounding their own Unit and the Interior thereof.

NOTES

The physical boundaries of each Cattall Point Condominium Unit are described in the Supplemental Declaration.

By purchase of any Unit depicted on the Plat, the purchaser of such Unit grants to Declarant, and Declarant hereby reserves, the sole and unlateral right, without the further consent of the purchaser, to amend this plat, or take such other action as is deemed necessary, in the Declarant's sole discretion, to conform the boundaries of the Units whom on this Plat to the Units' as built'.



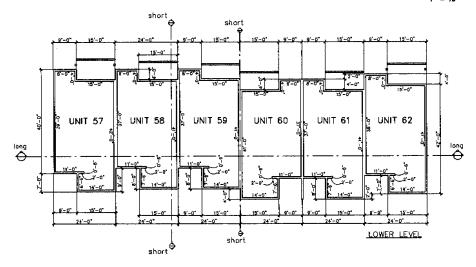
Book ______of Plats

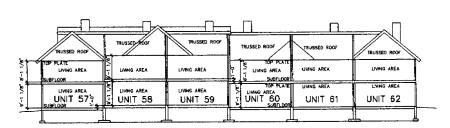
FLOORPLANS AND CROSS SECTIONS
PARCEL "B"
CATTAIL POINT CONDOMINIUMS
UNITS 57-62

8 0 16 32

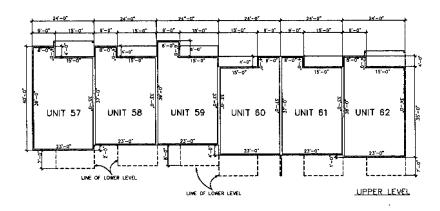
See Sheet 9
SITE PLAN
CATTAIL POINT CONDOMINIUMS

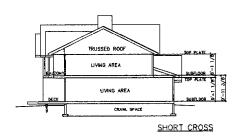
See Sheet 8 Floorplans and Cross Sections 3 Bay Garage — Units G57—G62

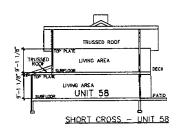




LONG CRCSS







Sheet 10 of 17

10130081 of Plats ASPEN RIDGE III 18 feet wide utility, perking drainage and most storage eastment along all roads. EXCEPT WHERE OTHERNEE SHOWN ON PLAT. 9585 Situate in the NE1/4 of Section 10, T. 18 N., R. 3 E., B.M., City of McCall, Valley County, Idaho 85 UNITS LEGEND 5 Foot Wide Spring Mountain Dedicated Public Right-of-Way found bross cop 0.135 Acres Ranch No. 4 Bk. 9, Pg. 12 set 5/8° rebor w, 12' wide Utility, Parking, Drainage and Snow Storage Easement set 1/2" rebor w/ Scale 1" = 40" 72 Lines found 5/8" rebar Parcel "C" calculated point 1.762 Acres 70 existing wetfands 569°02'15"W proposed wetlands (50) MS52/4'04'E 64.00' 151 N119'04'E 22.45' L52 MS0'22'21'E 128.25' L53 MS2'23'72'E 42.85' 154 M7'71'3'30'E 64.00' L55 MS5'10'3'E 84.00' L57 M3'74'81'2'E 27.85' L57 M3'74'81'2'E 27.85' L57 M3'81'30'E 241.76' L59 M49'3'30'E 241.76' L50 M49'3'30'E 241.76' L50 M49'3'30'E 43.36' Bearings based on plot of Aspen Ridge Sub. Phase I. Book 9, Page 45 Instrument No. 279772. Sand Court 52.38° 40.73° 31.79° ARC | RADAYS | BEARING | DI 139.41' | 700.60' | N36"25"54"E | 419.53' | 1000.60' | 5570"10" | N 152.03' | 100.00' | N88"33"12"E | 29.94' | 20.00' | S4"55"39"E | 390.22' | 735.00' | N23"08"15"E C104 29'38'21" C115 87'06'25" C116 24'02'15" 197.64 130.00 NB83312F 906.95 970.00 S520107'W 52.54 700.00 S120815'W 71.27 735.00 N35718F 20.02 735.00 N35718F 683.22 730.00 N00746'51'W 683.22 730.00 N00746'51'W 683.22 730.00 N00746'51'W ASPEN RIDGE PHASE I Condominium ties are to foundation corners Setbacks are determined from outermost building elements See Sheet 12 Floor Plans and Cross Sections UNITS 63-72 See Sheet 12 Attached Two Bay Garage Typical NOTES NOTES UNITS 63-72 By purchase of any Unit depicted on the Piot, the purchaser of such Unit grants to Declarant, and Declarant hereby reserves, the sole and unliateral right, without the

The Woodpecker Flot Exclusive Common Area is owned by the owners of the Woodpecker Flot Condominium Units as described in the Supplemental Declaration and pursuant to Section 55-1505(1)(c) of the Idaho Code.

A non-exclusive right of ingress, egress, and support through the Woodpecker Flat Exclusive Common Area is appurtenant to each Woodpecker Flat Condomishing Unit, and the Woodpecker Flat Exclusive Common Area is subject to subjec

Each Waadpecker Flat Condominium Unit Owner shall have the right to paint, repaint, tile, wax, paper or otherwise maintain, refinish and decorate the inner surfaces of the walls, cellings, and flaors, windows, and doors bounding their own Unit and the interior thereof.

The physical boundaries of each Woodpecker Flot Condominium Unit are described in the Supplemental Declaration.

File: aspenplot.3.deg Date: 14 NOV. 06

further consent of the purchaser, to amend this plat, or take such other action as is deemed necessary. In the Declarant's sole discretion, to conform the boundaries of the Units also won on this Plat to the Units as built'.

The side yard and rear yard setbacks on Parcels A, B, C and D-2 shall be 10 feet; The setbacks on Parcels A, B, C, and D-2 from Spring Mountain Boulevard right-of-way, the Dragonfly Loop right-of-way, the Aspen Ridge Lone right-of-way and the Peninsula Place right-of-way shall be 20 feet; The side yard and rear yard setbacks on Parcel D-1 shall be 5 feet, and the setback from Dragonfly Loop for Parcel 0-1 shall be 15 feet.

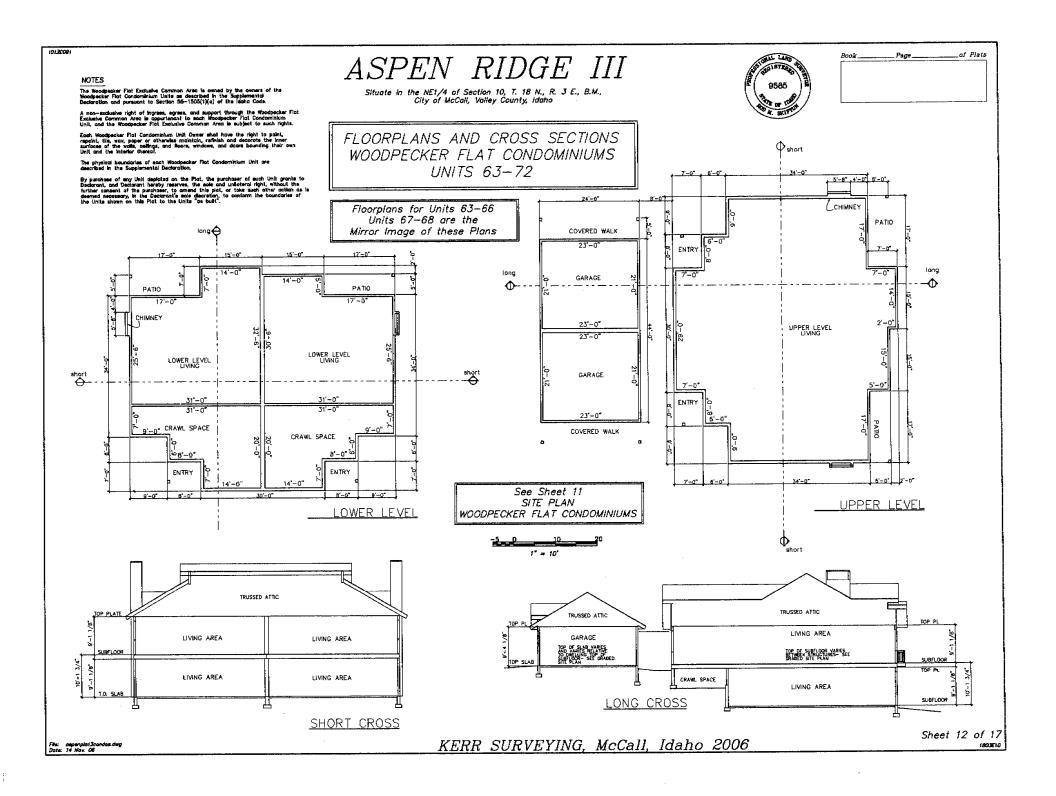
KERR SURVEYING, McCall, Idaho

2006

Sheet 11 of 17

SITEPLAN OF PARCEL "C"

WOODPECKER FLAT CONDOMINIUMS UNITS 63-72



Situate in the NE1/4 of Section 10, T. 18 N., R. 3 E., B.M., City of McCall, Valley County, Idaho



of Plats

"D-1" and "D-2", DRAGONFLY GLEN CONDOMINIUMS UNITS 73-85

See Sheets 14-16 Floor Plans and Cross Sections UNITS 73-85

2 and 3 Bay Garage Typical UNITS G73-G85

LEGEND

- found brass cap
- set 5/8" rebor w/
- set 1/2" rebor w/
- found 5/8" rebar colculated point

existing wetlands

pronosed wellands

Regrisor based on plat of Aspen Bidge Sub. Phase L. Book 9, Page 45 Instrument No. 279772.

Curves

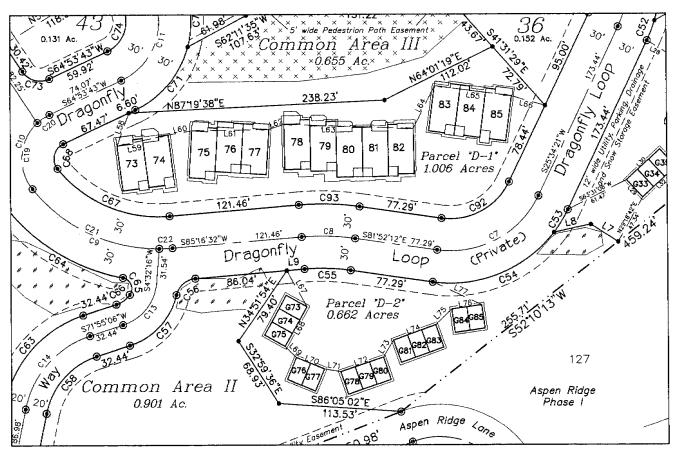
SITEPLAN OF PARCELS

See Sheet 8

	Lines				
NU	ď.	BEARING	DISTANCE		
T L	7	\$5717°45°€	30.37		
LI	8	N77"49"15"E	34.82		
L	9	\$8516'32"W	16.43		
L2		S58'06'36'E	25.09		
L2	9	N42'44'02"W	22.00		
1.3	9	N4715'58'E	42.00		
L3		54715'58'W	42.00		
L5		S19'49'07'W	32.68		
[£5	9	N77'47'30'E	48.08		
LB	ō	N80 41 58 E	22.59		
LE		N89'09'13'E	72.09		
L.B	2	N71"53"02"E	15.07		
1.5	3	\$88 02 09 E	126.15		
LB	4	N26'56'48"E	44.05		
L6	5_	582'24'38"E	71.81		
L6	6	S74'11'25 E	32.33		
L6	7	N29 00 11 W	38.35		
L6	8	N28'54'18'E	42.00		
L6	9	N45'36'44 W	14.53		
L7	0	N67'34'25 W	28.00		
1.7	71	NB0"10"13"W	15.14		
[17		\$71 03 13 W	42.DD		
17	3	\$30'53'35"W	18.11		
L7		S70 15 49 W	42.00		
1.7		\$45'55'18"W	20.86		
1.7		N8: 57'39"E	28.00		
17	7	N65'D2'02"W	50.01		

NUM	DELTA	ARC	RADIUS	BEARMG	DISTANCE
C7	72'33'28"	113.97	90.00	N61 51 05 E	106.51
CB	12'51'16"	49.36	220.00	N8B117'50'W	49.25
C9	55'54'16"	146.36	150.00	566'46'20 E	140.62
C10	103'42'55	81.46	45.00	\$13 02 15 W	70.76
C11	B3 15 51	87.72	60.00	N23'00'47'E	80.11
C13	67"22"50"	52.92	45.00	N3813'41"E	49.92
C14	60'31'55"	95.08	90.00	S41'39'09"W	90.72
C19	86 33 D1	67.98	45.00	54"27"19"W	61.70
C20	17'09'54"	13.48	45.00	S56"B"46"W	13.43
C21	5113'27"	134.11	150.00	\$64"25"55"E	129.68
C22	4'40'49"	12.25	150.00	NB7'36'57"E	12.25
C52	8'48'23"	19.91	130.00	N2111'09'E	19.89
C53	11'45'17"	24.62	120.00	N31'26'59'E	24.58
C54	60'48'11"	127.35	120,00	N674343E	121.45
€55	12'51'16"	42.63	190.00	N881750 W	42.54
C58	71'45'01"	25.05	20.00	\$49"24"02"W	23.44
C57	58 23 34	55.24	65.00	N42 43 19 E	53.41
C58	60'31'55"	73.95	70.00	S41'39'09"W	70.56
C64	40'31'34"	127.32	180.00	S59'04'59"E	124.68
C65	115'29'15"	20.16	10.00	N21'35'54 W	16.91
C86	35'48'07"	15.61	25.00	H54'02'02"E	15.35
C67	55'54'16"	117.09	120,00	NB6'46'20"W	112.50
CSB	103'42'55"	27.15	15.00	N13'02'15 E	23.59
C71	49'43'42"	78.11	90.00	N40 01 52 E	75.68
C73	B1 16 30	28.37	20.00	574"28"02"E	26.05
C92	72'33'28"	75.98	60.00	N61'51'05"E	71.01
C93	12'51'16"	56.09	250.00	N8817'50"W	55,97

85 UNITS



The Dragorffly Gien Exclusive Common Area is awned by the owners of the Dragorffly Gien Condominium Units as described in the Supplemental Declaration and pursuant to Section 55-1505(1)(c) of the Idaho Cade.

A non-exclusive right of ingress, egress, and support through the Dragonfly Glen Exclusive Common Area is appurtanent to sech Dragonfly Glen Condorninum Unit, and the Dragonfly Glen Exclusive Common Area is subject to such rights.

Each Dragonfly Glen Condominium Unit Owner shall have the right to point, repoint, tile, wax, paper or otherwise mointoin, refisials and decorate the inner surfaces of the walls, ceiting, and floors, windows, and doors bounding their own Unit and the interior thereof.

The physical boundaries of each Dragonfly Glen Condominium Unit are described in the Supplemental Declaration.

By purchase of any Unit depicted on the Plat, the purchaser of such Unit grants to by participes of any Onte Optical of the Processor of Sacretic Order of Sacretic Ord

NOTE

The side yard and rear yard setbacks on Parcels A, B, C and D-2 shall be 10 feet; The setbacks on Parcels A, B, C, and D-2 from Spring Mountain Boulevard right-of-way, the Dragonfly Loop right-of-way, the Aspen Ridge Lons right-of-way and the Peninsula Place right-of-way shall be 20 feet; The side yard and rear yord setbacks on Parcel D-1 shall be 5 feet, and the setback from Dragonfly Loop for Parcel D-1 shall be 15 feet.

wide utility, parking, drainage and anow store executed along all reeds UCEPT WHIRE OFHER VISE SHOWN ON PLAT.

inium ties are to foundation corner Sethecks are determined from outermost building elements



Situate in the NE1/4 of Section 10, T. 18 N., R. 3 E., B.M., City of McCall, Valley County, Idaho

FLOORPLANS AND CROSS SECTIONS PARCEL "D-1" DRAGONFLY GLEN CONDOMINIUMS UNITS 73-76

See Sheet 13 SITE PLAN DRAGONFLY GLEN CONDOMINIUMS

See Sheet 8 Floorplans and Cross Sections 2 and 3 Bay Garage Typical

The Dragonfly Gien Exclusive Common Area is owned by the owners of the Dragonfly Gien Condominium Units as described in the Supplemental Declaration and pursuant to Section 55-1505(1)(c) of the Islamia Code.

A non-exclusive right of ingress, agress, and support through the Dragonfly Gen Exclusive Common Area is appurtenant to each Dragonfly Gen Condominium Unit, and the Dragonfly Gen Exclusive Common Area is subject to such rights.

Each Dragonily Gien Condominium Unit Owner shall have the right to point, repaint, tile, war, pages or otherwise mointain, refinish and decorate the inner surfaces of the walls, ceilings, and floors, windows, and doors bounding their own Unit and the interior thereof.

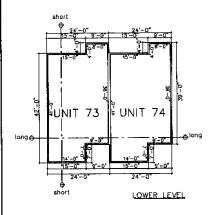


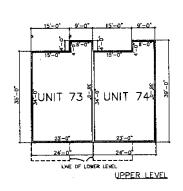


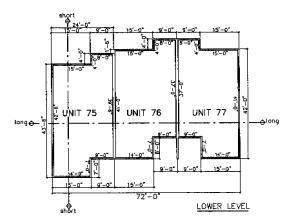
NOTES

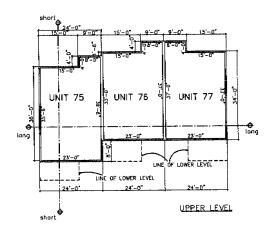
The physical boundaries of each Dragonfly Glen Condominium Unit are

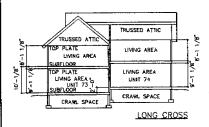
By purchase of any Unit depicted on the Plot, the purchaser of such Unit grants to Declarant, and Declarant hareby reserves, the sole and unilateral right, ethical the further consent of the purchaser, to arread the plot, or bees such other action as ledemed necessary, in the Declarant's sole discretion, to conform the boundaries of the Units shown on this Plot to the Units about?

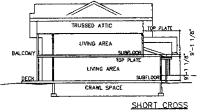


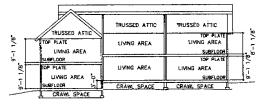




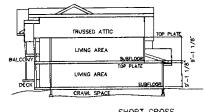








LONG CROSS



SHORT CROSS

KERR SURVEYING, McCall, Idaho 2006

Sheet 14 of 17

Situate in the NE1/4 of Section 10, T. 18 N., R. 3 E., B.M., City of McCall, Valley County, Idaho



Book	Page	of Plat
]		
İ		
L		

NOTES

The Dragonfly Glan Exclusive Common Area is owned by the essens of the Dragonfly Glan Condominium Units as described in the Supplemental Decignific and pursuant to Section 55-1505(1)(c) of the Idaho Code.

A non-exclusive right of ingress, egress, and support through the Dragonity Glar Exclusive Common Area is appurtenent to seach Dragonity Glar Condominium Unit, and the Dragonity Glan Exclusive Common Area is subject to such rights.

Each Dragonity Glen Condominium Unit Owner shall have the right to point, repoint, tile, wax, poper or otherwise maintain, refinish and decorate the inner surfaces of the walls, ceilings, and flaors, windows, and doors bounding their own Unit and the Interior thereof.

NOTES

The physical boundaries of each Drogonfly Gien Condominium Unit are described in the Supplemental Declaration.

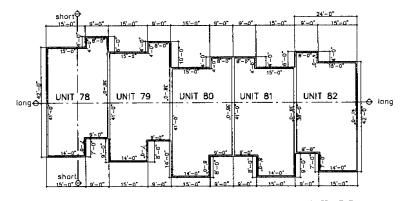
By purchase of any Unit depicted on the Plat, the purchaser of such Unit grants to Declarant, and Declarant hereby reserves, the sole and unfallered right, without the further consent of the purchaser, to amend this plat, or take such other action as a deemed necessary, in the Declarant's sole discretion, to conform the boundaries of the Units shown on this Plat to the Units about on the Units about on the Plat to the Units about



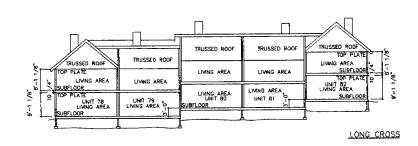
FLOORPLANS AND CROSS SECTIONS
PARCEL "D-1"
DRAGONFLY GLEN CONDOMINIUMS
UNITS 78-82

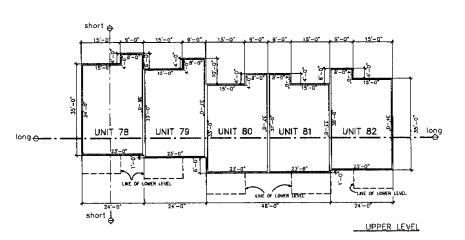
See Sheet 13 SITE PLAN DRAGONFLY GLEN CONDOMINIUMS

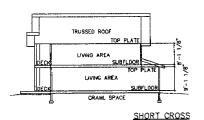
See Sheet 8 Floorplans and Cross Sections 2 and 3 Bay Garage Typical



LOWER LEVEL







Sheet 15 of 17

long A

⇔short

15'-0

⇔short

8'-0"

UNIT 83 | UNIT 84

15'-0'

24'-0"

UPPER AND LOWER LEVELS

UNIT 85

ASPEN RIDGE III

Situate in the NE1/4 of Section 10, T. 18 N., R. 3 E., B.M., City of McCall, Valley County, Idaho



Book	Page	or Pla
!		
!		

FLOORPLANS AND CROSS SECTIONS
PARCEL "D-1"
DRAGONFLY GLEN CONDOMINIUMS
UNITS 83-85

See Sheet 13 SITE PLAN DRAGONFLY GLEN CONDOMINIUMS See Sheet 8 Fioorplans and Cross Sections 2 and 3 Bay Garage Typical

NOTES

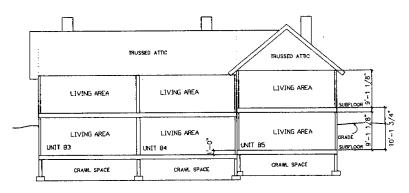
The Dragonfly Glen Exclusive Common Area is owned by the owners of the Dragonfly Glen Condominium Units os described in the Supplemental Declaration and pursuant to Section 55-1505(1)(c) of the Idaho Code.

A non-exclusive right of ingress, agress, and support through the Dragonfly Glan Exclusive Common Areo is appurtenent to each Standing Woods Condominium Unit, and the Dragonfly Glan Exclusive Common Area is subject to such rights.

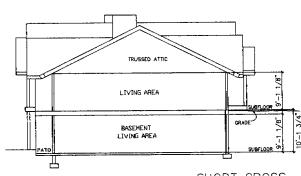
Each Dragonfly Gien Condominium Unit Owner shall have the right to point, repaint, tile, wax, paper or otherwise maintain, refinish and decorate the inner surfaces of the walls, ceilings, and floors, windows, and doors bounding their own Unit and the interior thereof.

The physical boundaries of each Dragonfly Glen Condominium Unit are described in the Supplemental Declaration.

By purchase of any Unit depicted on the Plot, the purchaser of such Unit grants to Declarant, and Declarant hereby reserves, the sale and unilateral right, without the further consent of the purchaser, to amend this plot, or take such other action as is deemed necessary, in the Declarant's sole discretion, to conform the boundaries of the Units shown on this Plot to the Units "as built".



LONG CROSS



SHORT CROSS

Sheet 16 of 17

CERTIFICATE OF OWNERS

KNOW ALL MEN BY THESE PRESENTS: that the undersigned are the owners of a parcel of land situate in the NET/A of Section 10, T. 18 N., R. 3 E., BM., City of McCoil, Yolfey County, ideho, more particularly described os follows:

Commencing at a bross cop marking the corner common to Sections 2, 3, 10, and 11, T. 18 N., R. 3 E., B.M., City of McCall, Valley County, Idaha, THE REAL POINT OF BEGINNING:

N., R. 3 E., 8.M., City of McCal, Volley County, Ideha, The BEAL POINT OF EXCIPAINAN

Insens. S. 070-46* W., 391-52 feet doing the line common to Sections 10 and 11, to a 5/6* rebor marting the northeast corner of List 127. Appar Ridge Subdivision, Phose I, os sheren on the official plot thereof, recorded in Book 9, on Page 43 of Plots, as instrument No. 279772. In the Office of the Recorder of Valley County, Ideha, thereof the County of Sections 12 of

hancs, 223.78 feet clong sold easterly right-of-way on a curve to the right, whose data angle is 1746/23", radius is 720.00 feet, and whose long chord bears N. 18'05'03" W., 222.85 feet,

fast, hance. 73.01 feet doing said easterly right-of-way on a curve to the left, whose delta angle is 0510/40°, radius is 830.00 feet, and whose long chard barrs N. 1246/12 W. 74.88 feet, to the line common to said Sections 3 and 10, as shown on that pertision Record of Servey recorded as instrument to. 278934 in Book 8, on Page 4 of Records of Survey in the Office of the Records of Vietey County), blobs.

S. 2875/39 E. 1, 1313.25 feet doing sold common line to the Point of Beginning, containing 25.388 Acres, more or less.

Bearings based on the plot of Aspen Ridge Subdivision No. 1, Instrument No. 279772, Book 9, Page 45 of Phots.

THAT IT IS THE WITENTION OF THE UNDERSIGNED TO AND THEY DO HEREBY INCLIDE SAID LAND IN THIS PLAT. THE EASEMENTS NOCATED ON SAID PLAT ARE MOT DESICATED TO THE PUBLIC, BUT THE ROOT TO USES AND EASEMENT IS HEREBY PEPPETUALLY RESERVED FOR PUBLIC UTILITIES AND FOR SUCH OTHER USES AS DESIGNATED HEREON, AND IN STRUCTURES OTHER THAN FOR SUCH UTILITY PURPOSES ARE TO SE ERECTED WITHIN THE LIMES OF THE EASEMENTS. THAT THE STREETS AND RIGHTS-OF-WAY SHOWN ON THIS FLAT ARE PRIVATE, AND THE CITY OF MECALL HAS NO RISTORMENT THERRIN.

THE DIMMERS HEREBY CERTEY THAT THE INDIVIDUAL LOTS BROWN ON THE PLAT MILL BE SERVED BY THE MOCALL MANIFORAL MERE SYSTEM COMMON TO ONE (1) OR MORE OF THE LOTS. THE OWNERS FURTHER CERTEY THAT THEY WELL COMPLY WITH IDAHO CODE 31-3805 CONCERNING REMEATION ROUTE SAID INSCLOSURE.

THE UNDERSIGNED HAVE ENTERED INTO A JOINT VENTURE AGREEMENT ON THE DAY OF 20 MARKIN E. WHITEMAN, SR., PRESIDENT OF MAILW, INC., AN IDAHO CORPORATION, OWNER OF THE ABOVE PROPERTY AND DANIEL C. PLUKERSON, PRESIDENT OF MAINTAIN WEST DEVELOPES, INC. DEVELOPER OF THE ABOVE PROPERTY DO HERBEY ACKNOWLEDGE THE ABOVE CERTIFICATE.

OWNER

MARVIN E. WHITEMAN JR., PRESIDENT

ACKNOWLEDGEMENT

STATE OF IDAHO

ON THIS DAY OF . REFORE ME THE UNDERSIGNED, A MOTARY PUBLIC IN AND FOR SAID STATE, PERSONALLY APPEARED MARVIN E. WHITEMAN JR. KNOWN OR JOENTIFIED TO ME TO BE THE PRESIDENT OF THE CORPORATION THAT EXECUTED THE INSTRUMENT OR THE PERSON WHO EXECUTED THE INSTRUMENT ON BEHALF OF SAID CORPORATION, AND ACKNOWLEDGED TO ME THAT SUCH CORPORATION

IN WITHESS WHEREOF, I HAVE HEREINTO SET MY HAND AND AFFIXED MY OFFICIAL. SEAL THE DAY AND YEAR IN THIS CERTIFICATE FIRST ABOVE WRITTEN.

MA CUMPLESION EADINES

MOTARY PURILIC FOR THE STATE OF IDAHO.

Situate in the NE1/4 of Section 10, T. 18 N., R. 3 E., B.M., City of McCall, Valley County, Idaho

DEVELOPER

DANIEL C. FULKERSON, PRESIDENT MOUNTAIN WEST DEVELOPERS, INC.

ACKNOWLEDGEMENT

ON THIS DAY OF . BEFORE ME THE LINDERSIGNED. A NOTARY PUBLIC IN AND FOR SAID STATE, PERSONALLY APPEARED DANIEL C. FULKERSON KNOWN OR IDENTIFIED TO ME TO BE THE PRESIDENT OF THE CORPORATION THAT EXECUTED THE INSTRUMENT OR THE PERSON WHO EXECUTED THE INSTRUMENT ON BEHALF OF SAID CORPORATION, AND ACKNOWLEDGED TO ME THAT SUCH CORPORATION

IN WITHERS WHEREOF, I HAVE HEREIMTO SET MY HAND AMB AFEWER MY GERICAL SEAL THE DAY AND YEAR IN THIS CERTIFICATE FIRST ABOVE WRITTEN.

MY COMMISSION EXPIRES

NOTARY PUBLIC FOR THE STATE OF IDAHO

CERTIFICATE OF SURVEYOR

I, ROD M. SKIFTUN, DO HEREBY CERTIFY THAT I AM A PROFESSIOMAL LAND SURVEYOR IN THE STATE OF IDAMO, AND THAT THIS PLAT AS DESCRIBED IN THE "CERTIFICATE OF OWNERS" WAS DRAWN FROM THE FIELD NOTES OF A SURVEY MADE ON THE GROUND UNDER MY DIRECT SUPERVISION AND ACCURATELY REPRESENTS THE POINTS PLATTED HEREON, AND IS IN COMPORMITY WITH THE STATE OF IDAMO COOR RELATING TO PLATS

IDAHO NO. 9585



CERTIFICATE OF THE COUNTY SURVEYOR

THIS IS TO CEPTEY THAT I MANE EXAMINED THE EDGEODING PLAT AND HAVE FORMIN THAT IT COMPLIES WITH THE STATE OF IDAHO CODE RELATING TO PLATS AND SURVEYS.

COUNTY SURVEYOR

HEALTH CERTIFICATE

Sonitary restrictions as required by idaho Code, Title 50, Chapter 13 have been extisfied based on the State of Idaha, Department of Environmental Quality (DEQ) approval of the design plane and specifications and the conditions imposed on the developer for continued enteraction of the confitory restrictions. Buyer is continued that at the time of this approval, no drinking water or sewer/septic facilities were constructed. Building construction can be allowed with appropriate building permits if drinking enter or sever facilities have since been constructed or if the developer is simultaneously constructing those facilities. If the developer falls to construct facilities or meet the other conditions of DEQ, then scallary restrictions may be reimposed, in accordance with Section 50-1326, idaho Code, by the issuance of a certificate of disapproval, and no construction of any building or shelter requiring drinking water or sever/septic facilities

City of McColl (City) Resolution 06-05 established a new wastewater policy that controls the lesuance of sever connection permits through their building permit process. As a result, lifting conitory restrictions is not a guarantee that sewer service will be provided to all late in the approved project. Availability of individual sever service connections is contingent upon obtaining building permits under the City's wastewater policy.

District Health Department, REHS

Date

APPROVAL OF THE PUBLIC WORKS DIRECTOR

I, THE UNDERSIGNED PUBLIC WORKS DIRECTOR IN AND FOR THE CITY OF McCALL, VALLEY COUNTY, IBANO, HERBY APPROVE THIS PLAT.

PUBLIC WORKS DIRECTOR, McCALL, IDAHO

___ Page ___

APPROVAL OF THE CITY ENGINEER

DATE

1, THE UNDERSIGNED ENGINEER IN AND FOR THE CITY OF MCCALL, VALLEY COUNTY, IDAHO, HEREBY APPROVE THIS PLAT.

CITY ENGINEER, McCALL, IDAHO

DATE

APPROVAL OF THE CITY PLANNING AND ZONING COMMISSION

ACCEPTED AND APPROVED THIS ___ DAY OF _____, 20___ BY THE CITY OF MICCALL PLANNING AND ZONNIG COMMISSION.

APPROVAL OF THE CITY OF McCALL

WE, THE UNDERSIGNED CITY CLERK AND MAYOR, IN AND FOR THE CITY OF MICCALL VALLEY COUNTY, IDANO, HEREBY CERTIFY THAT AT A REGULAR MEETING OF THE CITY COUNCIL HELD ON THE DAY OF , 20 , THIS PLAT WAS DULY ACCEPTED AND APPROVED.

HAVOR MCCALL IDAHO DATE

CITY CLERK, McCALL, IDAHO

DATE

CERTIFICATE OF THE COUNTY TREASURER

I, THE UNDERSIONED COUNTY TREASURER IN AND FOR THE COUNTY OF VALLEY, STATE OF IDAHO, PER THE REQUIREMENTS OF I.C. 50-1308, DO HEREBY CERTIFY THAT ANY AND ALL CURRENT AND ON DELINOUPS TOURTY PROPERTY THAT AND ON DELINOUPS TOURTH PROPERTY INCLIDED IN THIS SUBDIVISION HAVE SEEN PAID IN FULL. THIS CERTIFICATION IS VALID FOR THE NEXT THIRTY (30) DAYS GAY.

COUNTY TREASURER

CERTIFICATE OF THE COUNTY RECORDER

INSTRUMENT NUMBER

EX OFFICIO RECORDER

KERR SURVEYING. 2006 SHEET 17 OF 17 1803E101

FILE: Aspen 3 Back.dwg DATE: 27 Sept. 08

0130081

(Private)

0.189 Ac. 37

Common Area III 0.866 Ao.

Situate in the NE!/4 of Section 10, T. 18 N., R
City of McCall, Valley County, Idaho R. J.E., B.M.



CERTIFICATE OF SURVEYOR

of Plats

i, Red M. Sulfan, do hereby cardify that I am a professional land surveyor in the state of ladino, and that the part on searches in the "Cartificate of Carear" van dram from the field notes of a survey made on the ground under my dract supervision and accurately represents the path's ported hereon, and is in conformity with the state of latino code relating to plate and surveys.

Rod M. Skiftun Idaho No. 9586

ू इ अ

NOTES

ldaho Code

2. All properly shown on this Pol Is subject to this Moster Destroitor of Covenents and Conditions and Resircitions for Apart Rispo, Reserved as instrument No. 289,396 (Newtor Destroitor), and the Second Amended of Resircia Instrument No. 289,396 (Newtor Destroitor), and the Second Amended Amended Resircia Instrument No. 289,396 (Newtor Newton Rispo Newton Newton Instrument Newton of Instrument Newton Instrument Newton Instrument Rispo Resident Newton Instrument Newton In

No building or shelter which all require a water sloply of a seroge disposal facility for people using the pramises where such building or shelter is located ainto the precision until written approved in first obtained from the State Board of Health, by its deministration or int is despite approving plane and apositionalisms either for public states and/or seroge facilities or heliviation because and/or seroge facilities, per idano Code, Seroton 50-1224.

This plet is subject to compliance with I.C. Section 50-1334. Lots will be served by the McCall Municipal Water System. This subdivision is subject to the provisions of Idaho Code Section 31-3805 regarding the delivery of Impatton water.

- Reference is made to the public health letter on the regarding additional restrictions Lat shall not be reduced in size prior to approval from the Health Authority.
- 4. The Standing Woods Condominiums depicted on Pages 6, 7 and 8 of Aspen Ridge III Pict, recorded as instrument No. 317487 and all corresponding notes and references no larger apply to this Amendee Parcel A. . Porking shot be permitted within the Street right—of-way for Dragonfly Loop, but shall be laced autaids the paved traveled way for the street. See the Supplemental Gedardtan

porting requirements.

8. All arbitoche shall be eccording to the arbitoche appositied in the Miccal City Codn. as materias on March 16, 2009, with the following partifications/passphore: (a) The side yord and read on Foreits A. B. C and D. P. Shall be 10 feet; (b) The stabbacks and procedul A. B. C, and D. P. from the Dropontry Loop right-of-way shall be 20 feet.



9 16 30 Scale 1" = 30"

PHASE 1 PHASE 3

PARCEL "D-1"

36 0.152 ★c.

ģ.

LOOP

Parcel A

0.666 Ac.

1,008 Ac.

Dragonfly

Standing Woods
Condominium
3 Units (33–35)
see sheets 6, 7 and 8

Formerly

ō,

Aspen Ridge III Plat

Bearings based on Plot, Aspen Ridge III, Book 11, Page 18, Inst. No. 317487

LEGEND

ASPEN RIDGE PHASE I

11-01 ALLOS \$/1 OF LETUSEZ M.99,90.0S PLO I MODUL APLICO OS INSTIL M.99,90.0S UNPLATTED PROPERTY

127

- O found 5/8" rebox found 1/2" rebar
- found brast cap
- existing wetlands

CURVES

Cernate

SKIPTUN LAND SURVEYING, INC. 19784 HIGHWAY 55 McCALL, IDAHO 83638

208-634-3696/FAX 208-634-8475

File: HAMETON_ARS_PARCEL_A.dwg
Date: 15 May 2011 Sheet 1 of 2 303510

RESTRICTIVE COVENANTS

SECOND AMERIDED AND RESTATED SUPPLEMENTAL DECLARATION TO ASTEM RIDGE MASSER, DECLARATION FOR ASTEM RIDGE III INSTRUMENT NO. 34(£1,£0,34(£)). Understanding the decembers and its subject to the conditions established by the Restriction Commonts on Red in Office of the Recorder of value Commonts on Red in Office of the Recorder of value Commonts on Red in

HEALTH CERTIFICATE

INSTRUMENT NO. 34 16.34

sentary restrictions as required by Index Code, Tills 86, Chapter 13, howe been defined according to the letter to be read on file with the County Accorder to the apart lighting the conditions of approad. Sentary restrictions may a reimposed, in occordance with Seotion 59—1326, Idoho Code, by the temonical sentangement, in occordance with Seotion 59—1326, Idoho Code, by the temonical sentangement of the conditions of

District	
Health	١
Department,	l
6H3	-

This plat is being amended to show a change in the proposed use of Parcel A, formerly Standing Woods Condominiums. The proposed three condominium units shown on the Aspen Ridge III Plot will no longer exist and a single-family dwelling will replace it.

Instrument # 361637

VALLEY COUNTY, CASCADE, IDAHO
7-21-2011 01:19:16 No. of Pages: 2
Recorded for: CITY OF MCCALL
ARCHIE N. BANBURY Fee: 0.00 Ex-Officio Recorder Deputy

Situate in the NE1/4 of Section 10, T. 18 N., F

CERTIFICATE OF OWNERS

KNOW ALL HEN BY THESE PRESENTS. that the understoned one the entere of a parent of land stude in the NEILA of Section 10, T. 18 K., R. 3 and BM., City of Knowley County, Idaho, more particularly described as follows:

A percel of land situate in the NE 1/4 of Socition 10, T. 18 N., R. 3 E., 8M., City of McColl, Valley County, Idaho, mare particularly described as follows:

ommenting et an increa eap modeling the Section Corner common to Section 2, 3, 10, and 11, 18 k., R. 3 C., Salk., Citty of Models, Valley County, Voicin, as shown and that prolitions Ret of the Amount of the County of the County County, Legislation, There is a County of the Recorder of Veillage County, Legislation, Thince, S. 1004-87 %, Zalkid feet disorp the soundary of a deal Sections 10 and 11 to a 1/27 feet manifely the along common, to Propel A and Common Area IV, as above on that perforded point of and doubter for the County of the Coun

Thereon, S. (1014/64) field, 147,46 theat clong the boundary of Seathers 10 art 11, 17, 15 M, 25 E, SM, City of MacGin, Volume Care 1, 100 and 1, 100 art 11, 17, 15 M, 25 E, SM, 1014 of MacGin, Volume Care 1, 100 and 1, 100 are 1,

N. 4353471 E., 173.44 text story the said centarly right-not-way to a \$/\$" reser.
18.91 text doing set centarly right-newsy or a tempert curve to the left, whose radius is
10.000 feet, dett ongle 674527; mni whose long shard bears #2111109E., 19.98 feet, to a
1/2" redor mething be center common to bear feeten A and Common Area N;
1,41,52.55 feet, slong the boundary of seal Area A and Common Area N;
1,41,52.55 feet, slong the boundary of seal Area A and Common Area N; to the
PONT Of SECTIONED contributing todate forms may

Bearings based on the Plat of Aspen Ridge III, recorded in Book 11, Page 18, Inst No. 317487.

THAT IT IS THE WITEHTOM OF THE LUDGESGAMED TO AND THEY DO HESERY MICLLIES AND LAND MITHS PLAT. THE EXPOSEDITES WORKING ON SUM PLAT, ANE NOT BEDICATED TO THE ROBIT TO LISE SAND EXPOSEMENTS IN SECRET PERFECTALLY PRESENTED FOR PRINCIPULES OF THE EXPOSEDITES THAT FOR SLICH UTLITY PURPOSES ARE TO BE EXPOSEDITES. THAT THE SUBSETIES AND BOATTS—OF—WAY SHOWN ON THIS PLAT, ARE PROVATE, AND THE CLIFF OF BOATTS—OF—WAY SHOWN ON THIS PLAT, ARE PROVATE, AND THE CLIFF OF MOCKLITHAS NO

THE COMERSE HERBEY CERTRY THAT THE HONOULAL LOTS SHOWN ON THE PLAT WILL BE SERVED BY THE LOCALL MUNICIPAL WINES STREET CAMBON TO ONE OF PLAT WELL COMEN WITH DIAHO COOKS 31-3805 CONCESSING THAT THEY WILL COMEN'S WITH DIAHO COOKS 31-3805

THE UNDESCRIPE HAVE EMPIRED HTD A SUM! TRITINES ADRESSENT ON HE — DAY OF MANNEY HAVE A SUM! TRITINES ADRESSENT ON HE — DAY OF THE ABOVE ARROWSH, AND DAY OF THE ABOVE ARROWSH, AND DAY OF THE ABOVE ARROWSH, AND DAY OF THE ABOVE ARROWSHIP AND DAY OF THE ABOVE ADRESSENT AND DAY OF THE ABOVE ADRESSENT AND THE ABOVE ADMINISTRATION AND THE ABOVE ADMINIS

OWNER

MARVN E. WHITEMAN JR., PRESIDENT WALK, INC., AN EXAMO CORPORATION

ACKNOWLEDGEMENT

STATE OF BAHO

IN MINESS WHEREOF, I HAVE HERELATO SET MY HAND AND AFFIXED MY OFFICIAL THE DAY AND YEAR IN THIS CERTIFICATE PIRST ABOVE WRITTEN,

MY COMMISSION EXPRES

NOTARY PUBLIC FOR THE STATE OF IDAH

File: HANDLON_ARS_PARCEL_A.dwg
Date: 15 May 2011

DEVELOPER

RAY WOODS, PRESIDENT MOUNTAIN WEST DEVELOPERS, INC.

ACKNOWLEDGEMENT

STATE OF DAHO

IN WITHESS WHEREOF, I HAVE HEREUNTO SET MY HAND AND AFFIXED MY OFFICIAL SEAL THE DAY AND YEAR IN THIS CENTIFICATE FIRST ABOVE WRITTEN.

MY COMMISSION EXPIRES

NOTARY PUBLIC FOR THE STATE OF IDAHO

CERTIFICATE OF SURVEYOR

I, AQD M. SMFTIM, OD HEBBY CERRY THAT I MA A PROFESSIONAL LAND SURFEYOR IN THE SYNE OF DUMO, AND THAT THIS PLAY AS DESCRIBED IN THE CRETIFICATION OWNERSOF WAS DRAWN FROM THE FEELD HOUSE OF A SURFEY MOULD IN THE GROUND UNICER MY DRECT SURFEYSIONS THAT CONCENTED A PROFESSION TO FEED THE SACTION HEBBOW, AND SIM CONFIDENTY WITH THE STATE OF DAHO CODE RELATING TO PLAYS AND SIMPLYS.



CERTIFICATE OF THE COUNTY SURVEYOR

THIS IS TO CERTIFY THAT I HAVE EXAMINED THE POREGOING PLAT, AND HAVE FOUND THAT IT COMPILES WITH THE STATE OF IDAHO CODE RELATING TO PLATS AND SURVEYS.



SKIFTUN LAND SURVEYING, INC. 13784 HIGHWAY 55 McCALL, IDAHO 83638 208-634-3696/PAX 208-634-8473

APPROVAL DIRECTOR O_F THE**PUBLIC** WORKS

Book |

. Page....

of Plate

I, THE UNDERSIGNED PUBLIC WORKS DIRECTOR IN AND FOR THE CITY OF MICCALL VALLEY COUNTY, IDAHO, HEREBY APPROVE THIS PLAT.

PUBLIC WORKS DIRECTOR, McCALL, IDAHO

I, THE UNDERSIGNED ENGINEER IN AND FOR THE CITY OF MICCALL, VALLEY COUNTY, BANG, HEREBY APPROVE THIS PLAT. APPROVAL OF THE CITY ENGINEER

DITY ENGREER, NACALL, IDAHO

APPROVAL OF THE CITY PLANNING AND ZONING COMMISSION

ACCEPTED AND APPROVED 1HIS ____DAY OF ____ --- 20 --- BY THE OITY OF MACALL

CITY OF McCALL APPROVAL OF THE

WE, THE WEIGHSCHIED OFF CLERK AND MAYOR, N. AND FOR THE CITY OF MOCHL, VALLEY COUNTY, DAVID, HORRERY CREATEY THAT, AT A REGULUE, MEETING OF THE CITY COUNCIL, HEDD ON THE COUNCIL HEDD ON THE COUNCIL HEDD ON THE COUNCIL HEDD ON THE COUNCIL HE C

NAYOR, MCCALL, IDAHO

DATE

CITY CLERK, MCCALL, IDAHO E V

COUNTY TREASURER CERTIFICATE OF THE

I, THE UNDERSONED COUNTY THEASURES IN , MO FOR THE COUNTY OF UPLIES, STATE OF DAMPA EFET THE REQUESTED ITS OF IL. SU-1438 DO, MEGBEY CORPET YAIL ANY, MO ALL CUMPRETY AND ON DELAYABLEY COLUMNY PROPERTY TAKES FOR THE PROPERTY INCLUDED ON THIS SUBJECTION ENDINABLE HAVE BEEN PULL IN FULL. THIS CENTRICATION IS VALUE TORT THE MEXIT THISTY (39) DAYS DWILK.

COUNTY TREASURER

COUNTY CERTIFICATE OF THE RECORDER

STATE OF VALLEY

NSTRUMENT NUMBER

OF PLATS ON PAGE HDREBY CERTIFY THAT THIS INSTRUMENT MAS CITED FOR ECOPED AT THE REQUEST OF THE REQUEST OF THE RECUEST OF THE RE

EX OFFICIO RECORDER

SHEET 2 OF 2 1803E101

VALLEY COUNTY, CASCADE, IDAHO 8,5-2016 01:11:01 PM No. of Pages: 4 hstrument # 400054 **SUGLAS A. MILLER** Officio Recorder Deputy corded for : RALPH MILLER

Located in the NE /4 of Section 10, T.18N., R.3E., A REPLAT OF PORTIONS OF ASPEN RIDGE III City of McCall, Valley County, Idaho

1/4 CORNER CPAF WST.∦ 198003 (PUBLIC) SOUTH PLACE PARCEL C 1.76 Ac. SHEET 2 ASPEN RIDGE # BOOK 11 PAGE 18 OF PLATS INSTRUMENT NUMBER 317487 7733 ASPEN RIDGE LANE (PUBLIC) CATTAIL COMMAN AND A PARCEL D-2 0.66 Ac. SHEET 3 DRAGONFLY LOOP PARCEL D-1 1.01 Ac. 75.4 ASPEN RUDGE SUBDINISION PHASE I BOOK 9 PAGE 45 OF PLATS INSTRUMENT NUMBER 279773 CP&F WST. # 198998 HUSTRUMENT PARCE SO OF H

1. All prepriètes aimme are this Park ore auther to the Moster Caudination of Commonitor and Contillations and Relativistics for Appel Rélation, Recorded on Instrument No. 2008.159 and the Supplimental Designations to August Rélation Relativistics and Relativistics of August Rélation and Appel Rélation and August Rélation an

2. The related dress shown on Sheet 3 of this plot are subject to regulation by the AMY Copps of Engineeric (ACCE). Any proposed change must be submitted to, reviewed and approved by the ACCE prior to work being done.

The City of ArcCast Satbacks specified in ArcCast City Code on expected on rich 15, 2005 and capty to the property which is the exhipter of this merided fluct, and shall superside Saction 7.4 of the Supplemental Designation reproduct with the Yalley County, loans Recorder as Instrument No. 361638.

A Granchiter level mit to assessely within 6" of the existing surface in work over at the subdivision required packet constitution method. The owner for each to that it required to the placing the solving of the corresponds to the minimum of 2 that the expense absorbed 2022(8) for the subdivision of the constitution of the control of the sport A for the subdivision as serviced production of the control of the sport A for the subdivision of the sport A the for the control of the sport wheel the subdivision of the sport A the for the level of the sport of the sport of the sport of the sport A the for the level of the sport of

5. There shall be no further division of any lot depicted on this Plat without prior approval of the Health Authority.

7. All distances shown on this plat are represented as ground measurements No additional domestic mater supply shall be installed beyond the water stem approved in the Sanitary Release.

8. All Littlity Easements shown on this plot are granted to Public Utilities The significant trees shown on this plot shoß not be removed unless determined to be unhealthy or hazardous by the City Arborist.

10. Any structure on Lot 57 shall not exceed a height of twenty—seven feet (27 ft.) when measured from existing grade to the host like of the front lagace of the structure.

SCALE: 1" = 100'
lased on Spring Mountain Rench Subdivision No. Book 9 Page 12 of Plats

LEGEND

- FOUND BRASS CAP MONUMENT
- FOUND 5/8" IRON PIN FOUND ALUMINUM CAP MONUMENT
- SET 5/8" X 30" REBAR MKD LS 8577 SET 1/2" X 24" REBAR MKO LS 8577

FOUND 1/2" IRON PIN

- CALCULATED POSITION NOTHING SET

SECESH ENGINEERING, INC.

McCall, Idaho

DISTRICT HEALTH DEPARTMENT, ENS

Sanilary restrictions as required by John Code Tills 30, Chapter 13 have been stilled occurring to the letter to be read on file with the County Recorder or the opent listing the conditions of approved. Sanilary restrictions may be re-imposed in occordance with section 50–1126, totals Code, by the features of a certificative of despaperum.

HEALTH CERTIFICATE

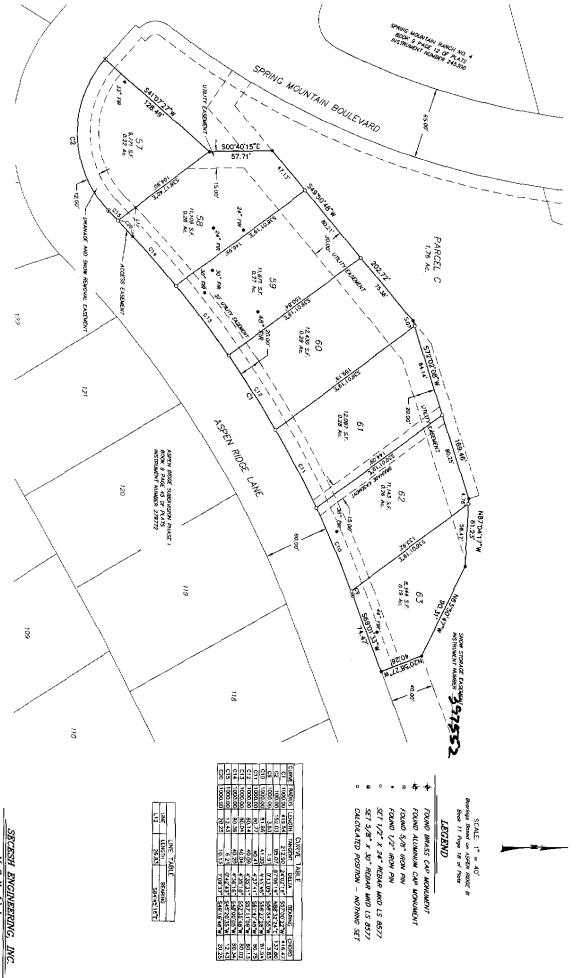
FOUND D./8" REBAR W/RED PLASTIC CAP W/O "COMTROL" WENTRED AS "SOMMIT" IN THE CITY OF MICCALL CONTROL POINT NETWORK

ź

40CBN

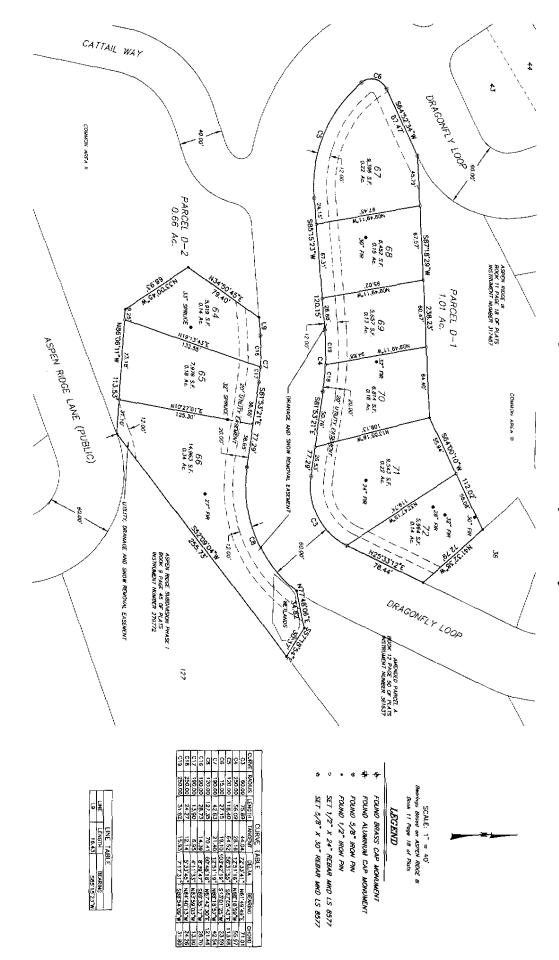
SHEET NO. 1 OF 4

Located in the NE /4 of Section 10, T.18N., R.3E., A REPLAT OF PORTIONS OF ASPEN RIDGE III City of McCall, Valley County, Idaho



McCall, Idaho SHEET NO 2 OF 1

A REPLAT OF PORTIONS OF ASPEN RIDGE III Located in the NE /4 of Section 10, T.18N., R.3E., City of McCall, Valley County, Idaho



SECESH ENGINEERING, INC.

McCall, Idaho
SHEFT NO. 3 OF 4

Book 13 Page 2 of Plats, Inst #

Located in the NE / A REPLAT OF PORTIONS OF ASPEN RIDGE III City of McCall, Valley County, Idaho /4 of Section 10, T.18N., R.3E.,

5
₹.
3
7
≈
73
5
N
-
0
٦,
9
3
3
2
77

OF THE PROPERTY MEREINAFTER DESCRIBED:

Three parcess of land, Parcel C, D1 and D2 of Aspen Ridge III, situated in the NE 1/4 of Section 10, 1.18N. R.X., B.M., more particularly described as follows:

CAMEDICING at the northeast corner of said Section 10 as sharm on the plot of said Agean Ridge III.

CAMEDICING at the northeast corner of said Section 10 as sharm on the plot of said Agean Ridge III.

Recorded in Book 11 of Page 18 of Rain, as instrument Number 317427, Records of Valley County, Idaha; there, along the east line of said Section 10.

A.) SOID-14-67%, 880.64 feet, threes, departing and section line.

B.) RASSISTAM, SOLDS feet to he southwasterly corner or said Page 10 the northeaty feet of the sold Page III. Frough the oldering courses: sload the northeaty there, and the sold Page III. Frough the soldering courses: sload the northeaty special page 10 the sold Page III. Frough the soldering to the soldering and distance of SCFUO 25 th, 185.01 test to the sold Page III. Frough the soldering to the sold becomes and distance of SCFUO 25 th, 185.01 test to should 50 the sold plant the soldering to the soldering to the soldering to the sold becomes and distance of SCFUO 25 th, 185.01 test to should 50 the sold plant the soldering to the sold Ridge 10 the soldering to the sold Ridge 10 the soldering to the soldering to the sold Ridge 10 the soldering to the sold Ridge 10 the soldering to the soldering t

PARCEL DI:

CAMACHOWS at the northeast come of said Section 10 as shown on the pict of said Aspen Ridge III, rescribed in Book 11 at Page 18 at Plate, as instrument Number 317487, Records of Valley County, Idahas thereo, along the said the of said Section 10.

Thereo, along the said the of said Section 10.

A) S.DU4467M, 1983.84 feet, thereo, deporting said socilors line,
A) S.DU4467M, 1983.84 feet, thereo, deporting said socilors line,
B) 148955147M, 1923.73 feet to a fewfol 1/277-rest; the sasterly comer of said Parcel DI, the POWT OF BECOMMENC, thereo, doing the boundary of said Parcel DI through the following courses: doing the northerly Right—or-Nety there to Torquoth (1000).

1) \$257312" N. 78.4 feet to a found \$50" return the beginning of a tadgent curve. (Increase April 2) Such resister found as defect the return of the right howing a reduced \$6.000 feet, on are largeful of 75.59 feet, through a central engine of 72.534 feet to a found \$50" them themset, begand from add curve.
3) \$457327" N. 77.22 feet to a found \$50" rebox, the helpforting of a longent curve, there, as 3, \$457327" N. 77.22 feet to a found \$50" rebox, the helpforting of a longent curve, there, as 4.) Northwesterly lends good cover to the seth through a central engine of 125116", and a chord bearing and distance of 8.827.85" feet to a found \$50" rebox, themset, through a feet found \$50" rebox, themset, through a feet found \$50" rebox, themset found \$50" rebox through a central engine of 125116", and a chord bearing and distance of 120,00 feet, on are largeful of 128.40 feet, through a central engine of \$50.00 feet, thro

7.) Northeaderly along sold curve to the cight holding a collect of 150 feet, on arc length of 27.15 feet, through a certical appeal of 103.473/25, and a chost bearing and delayers of N.1501.25 E., 33.56 feet to a found 3.75 returns a characteristic and compared to the collection of N.1501.25 feet to a found 1.75 return, thence, departing sold Right-of-May, 9.) N.8776/25 E., 238.27 feet to a found 1.75 return thence.
10) N.8776/25 E., 238.27 feet to a found 1.75 return. Thence.
11) N.8776/25 feet to a found 1.75 return.
12) N.8776/25 feet to a found 1.75 return.
13) N.8776/25 feet to a found 1.75 return.
14) N.8776/25 feet to a found 1.75 return.
15) N.8776/25 feet to a found 1.75 return.

CAMBICINE, to the northeast comment of said Section 10 as shown on the plot of said Aspen Ridge III.

CAMBICINE, the page 18 of Ridge, as Instrument Number 177487, Records of Valley County, Idaha; there are depositing said section line.

A) SCDY-1678, 516.41 feet; there, depositing said section line.

A) SCDY-1678, 516.41 feet; there, depositing said section line.

B) RASSOSY-178, 1516.31 feet to a found 1/2 reduc, the catalety corner of said Farcel D2, they POWL D5

B) RASSOSY-178, 1516.31 feet to a found 1/2 reduc, the result is closing courses:

A) RASSOSY-18, 1516.31 feet to a found 1/2 reduc the result.

A) RASSOSY-18, 1516.32 feet to a found 1/2 reduc the result.

A) RASSOSY-18, 1516.31 feet to a found 1/2 reduc the result.

A) RASSOSY-18, 1516.31 feet to a found 1/2 reduct thereon.

A) RASSOSY-18, 1516.31 feet to a found 1/2 reduct thereon.

A) RASSOSY-18, 1516.31 feet to a found 1/2 reduct thereon.

A) RASSOSY-18, 1516.31 feet to a found 1/2 reduct thereon.

A) RASSOSY-18, 1516.31 feet to a found 1/2 reduct thereon.

A) RASSOSY-178, 1516.31 feet to a found 1/2 reduct thereon.

A) RASSOSY-178, 1516.31 feet to a found 1/2 reduct thereon of LOUIS TOTAL CONTROL (Feet Control 1/2 reduct thereon of LOUIS TOTAL CONTROL (Feet Control 1/2 reduct thereon of LOUIS TOTAL CONTROL (Feet Control 1/2 reduct thereon of LOUIS TOTAL CONTROL (Feet Control 1/2 reduct thereon of LOUIS TOTAL CONTROL (Feet Control 1/2 reduct thereon of LOUIS TOTAL CONTROL (Feet Control 1/2 reduct thereon of LOUIS TOTAL CONTROL (Feet Control 1/2 reduct thereon.

A) RASSOSY-18, 1516.41 feet to the POWLT OF BECOMMING.

that it is the intention of the undersigned to and they do hereby include soid land in this Plat

MCCALL VENTURES, LLC

COMMUNITY DEVELOPMENT DIRECTOR

I, THE UNDERSIGNED COMMUNITY DEVELOPMENT IN AND FOR THE CITY OF MCCALL, VALLEY COUNTY, IDAHO, HEREBY APPROVE THIS PLAT OF "FIRST AMENDED ASPEN RIDGE III".

COMMUNITY DEVELOPMENT DIRECTOR ~ McCALL, IDAHO

APPROVAL OF THE CITY ENGINEER

I, THE UNDERSIGNED CITY ENGINEER IN AND FOR THE CITY OF MICHAL WILLEY COUNTY IDAHO, HEREBY APPROVE THIS PLAT OF "FIRST AMENDED ASPEN RIDGE III".

CITY ENGINEER - MCCALL, IDAHO

APPROVAL OF THE CITY PLANNING AND ZONING COMMISSION

ACCEPTED AND APPROVED THIS _______DAY C
MCCALL PLANNING AND ZONING COMMISSION.

ACKNOWLEDGMENT

County of STATE OF _

IN WINESS WHEREOF, I have hereunto set my hand and affixed my official seal, the and year in this certificate first above written.

NOTARY PUBLIC FOR IDAHO
My Commission Expires:

APPROVAL OF THE CITY OF McCAIL

I, THE UNDERSIONED, CITY CLERK IN AND FOR THE CITY OF McCALL, VALLEY COUNTY, IDAHO, HEREBY CERTIFY THAT AT A REGULAR MEETING OF THE CITY COUNCIL HELD ON THE DAY OF................., 2018, THIS THEST AMENDED ASPEN RIDGE III WAS DULY ACCEPTED AND

CITY CLERK ~ McCALL, IDAHO

CERTIFICATE OF COUNTY SURVEYOR

1. JOHN RUSSELL REGISTERED PROFESSIONAL LAND SUPREYOR FOR MILEY COUNTY, IDAHO, DO HEREBY CERTIFY THAT I HAVE CHECKED THIS PLAI AND THAT IT COMPLIES MITH THE STATE OF IDAHO COOL RELATING TO PLATS AND SUPPEYS.

ERTIFICATE OF SURVEYOR

I, RALPH MILLER, DO HEREBY CERTIFY THAT I AM A RECISTERED PROFESSIONAL LAND SURVEYOR IN THE STATE OF IDAHO, AND THAT THIS PLAT SE DESCRIBED IN THE CERTIFICATE OF OWNERS."

MAS DRAWN FROM THE FIELD NOTES OF A SURVEY MADE ON THE GROUND UNDER WY DIRECT SUPERVISION AND ACCURATELY REPRESENTS THE POINTS PLATED HEREON, AND IS IN CONFORMITY WITH THE STATE OF IDAHO CODE RELATING TO PLATS AND SURVEYS.

RALPH MILLER

ASSISTER SE 8577

CERTIFICATE OF COUNTY TREASURER

I. THE UNDERSIONED, COUNTY TREASURER IN AND FOR THE COUNTY OF IMILEY, STATE OF IDAHO, PEER THE RECUMENANTS OF I.C. 50—1308, DO HEREBY CERTIFY THAT ANY AND ALL CURRENT AND/OR DELINIOUERIT COUNTY PROPERTY IMAES FOR THE PROPERTY INCLUDED IN THIS SUBDIVISION HAVE BEEN PAID IN FULL. THIS CERTIFICATION IS VALID FOR THE NEXT THIRTY (30) DAYS ONLY.

RP M059200000B0 RP M059200000C0 RP M059200000D0

COUNTY TREASURER

SECESH ENGINEERING,

McCall,

SHEET NO. 4 OF 4

Instrument # 279774

VALLEY COUNTY, CASCADE, IDAHO

2004-01-30 11:15:57 No. of Pages:● Recorded for : RAY WOODS

LELAND G. HEINRICH

Ex-Officio Recorder Deputy Index to: RESTRICTIVE COVENANT

MASTER

Instrument # 289339

VALLEY COUNTY, CASCADE, IDAHO 01:45:57 No. of Pages: 93

2004-11-10 Recorded for : RAY WOODS

LELAND G. HEINRICH

Ex-Officio Recorder Deputy Index to: RESTRICTIVE COVENANT

Fee: 279.00

DECLARATION OF

COVENANTS, CONDITIONS AND RESTRICTIONS

FOR

ASPEN RIDGE

THIS MASTER DECLARATION OF COVENANTS, CONDITIONS AND RESTRICTIONS FOR ASPEN RIDGE is made effective as of the 27th day of January, 2004, by Aspen Ridge, J.V. a joint venture between FMW, LLC, an Idaho limited liability company, and WNLW, Inc. and Idaho Corporation, (Grantor" and "Class B Member").

TABLE OF CONTENTS

	<u>P</u> :	<u>age</u>
ARTICLE I:	RECITALS	
	Property Covered	1
1.1		
1.2	Residential Development; Golf Course	
1.3	Purpose of Master Declaration.	1
ARTICLE II:	DECLARATION	2
ARTICLE III:	DEFINITIONS	
3.1	"Architectural Committee"	3
3.2	"Articles"	3
3.3	"Assessments"	3
3.4	"Association"	3
3.5	"Association Rule"	
3.6	" <u>Board</u> "	
3.7	"Building Envelope"	3
3.8	"Building Lot"	
3.9	"Bylaws"	
3.10	"Cluster Homes"	
3.11	"Common Area"	3
	"Condominium"	2
3.12		
3.13	"Design Guidelines"	
3.14	"First Mortgage"	
3.15	"Grantor"	
3.16	"Improvement"	
3.17	"Limited Assessment"	
3.18	"Local Association"	
3.19	"Local Association Board"	
3.20	"Local Common Area"	
3.21	"Master Association"	
3.22	"Master Declaration"	
3.23	"Member"	5
3.24	"Mortgage"	5
3.25	"Owner"	
3.26	"Person".	5
3.27	"Phase"	
3.28	" <u>Plat"</u>	
3.29	"Project Documents"	
3.30	"Property"	
3.31	"Recreational Facilities"	
3.32	"Regular Assessment"	
3.33	"Special Assessment"	
3.34	"Supplemental Declaration"	
3.35	"Waterway"	
5.55	TI MENT TIME	0
ARTICLE IV:	GENERAL AND SPECIFIC RESTRICTIONS	7

4.1	Improvements - Generally	7
4.2	Exterior Maintenance; Owner's Obligations.	
4.3	Landscaping.	
4.4	Nuisances	
4.5	No Hazardous Activities	
4.6	No Mining or Drilling.	
4.7	Insurance Rates.	
4.8	Vehicles	
4.8	Animal&Pets.	
4.10	No Temporary Structures.	
4.10	Drainage	
4.11	Grading	
4.12		
4.13	Water Supply Systems.	
	Sewage Disposal Systems.	
4.15	Water Rights Appurtenant to Subdivision Lands	
4.16	Energy Devices, Outside	
4.17	Signs	
4.18	Antennae	
4.19	No Further Subdivision	
4.20	<u>Leasing</u>	
4.21	Interval Interests	
4.22	Grantor Right of Development	
4.23	Compliance with Laws.	11
ADTICLEM	AD HOMEOURIERG' ACCOCIATION DIO	10
ARTICLE V:	AR HOMEOWNERS' ASSOCIATION INC	
5.1	Organization of Aspen Ridge Homeowners' Association	
5.2	Membership	
5.3	Voting	
	5.3.1 Class A Members	
5.4	5.3.2 <u>Class B Members</u>	
5.4	Meetings of Master Association.	
5.5	Board of Directors and Officers	
5.6	Power and Duties of the Master Association.	
	5.6.1 <u>Powers</u>	
	5.6.1.1 Assessments	
	5.6.1.2 Right of Enforcement	
	5.6.1.3 <u>Delegation of Powers</u> .	
	5.6.1.4 Association Rules	
	5.6.1.5 Emergency Powers	
	5.6.1.6 <u>Licenses, Easements and Rights-of-Way</u>	
	5.6.2 <u>Duties</u>	
	5.6.2.1 Operation and Maintenance of Common Area	
	5.6.2.2 Reserve Account.	
	5.6.2.3 Maintenance of Berms, Retaining Walls and Fences	
	5.6.2.4 Taxes and Assessments	
	5.6.2.5 Water and Other Utilities	
	5.6.2.6 <u>Insurance</u>	
	5.6.2.7 Rule Making	
	5.6.2.8 Newsletter	
	5.6.2.9 Architectural Committee	16

	5.6.2.10 Enforcement of Restrictions and Rules	16
5.7	Budgets and Financial Statements	17
5.8	Manager	17
5.9	Personal Liability	17
ARTICLE VI:	LOCAL ASSOCIATIONS	18
6.1	Creation by Grantor.	18
6.2	Members of Local Associations.	18
6.3	Voting in Local Associations.	
6.4	Meetings of Local Association	
6.5	Management, Powers and Duties	
0.5	11 things 11 things with a second sec	
ARTICLE VII	RIGHTS TO COMMON AREAS	19
7.1	Use of Common Area	
7.2	Designation of Common Area.	
7.3	Delegation of Right to Use.	
7.3 7.4	Damages	
7.4	<u>Damages</u>	
ADTICLE VIII	: ASSESSMENTS	20
8.1	Covenant to Pay Assessments.	
0.1	8.1.1 Assessment Constitutes Lien.	
	 -	
0.0	8.1.2 <u>Assessment is Personal Obligation</u> . Uniform Rate of Assessment	
8.2		
8.3	Regular Assessments.	
	8.3.1 Purpose of Regular Assessments	20
	8.3.2 Computation of Regular Assessments	
	8.3.3 Amounts Paid by Owners	
8.4	Special Assessments.	21
	8.4.1 <u>Purpose and Procedure</u>	21
	8.4.2 Consistent Basis of Assessment	
8.5	Limited Assessments	22
8.6	Assessment Period	
8.7	Notice and Assessment Due Date	
8.8	Estoppel Certificate.	22
8.9	Special Notice and Quorum Requirements	22
ARTICLE IX:	ENFORCEMENT OF ASSESSMENTS; LIENS	24
9.1	Right to Enforce.	
9.2	Assessment Liens.	
	9.2.1 <u>Creation</u> .	
	9.2.2 <u>Claim of Lien</u> .	
9.3	Method of Foreclosure	
9.4	Required Notice.	25
9.5	Subordination to Certain Trust Deeds.	
9.6	Rights of Mortgagees.	
- **		
ARTICLE X:	INSPECTION OF ASSOCIATION'S BOOKS AND RECORDS	26
10.1	Member's Right of Inspection.	
10.1	Rules Regarding Inspection of Books and Records.	26
10.2	Director's Rights of Inspection.	
10.5		

ARTICLE XI:	ARCHITECTURAL COMMITTEE	27
11.1	General	27
11.2	<u>Creation</u>	27
11.3	Expenses	27
11.4	Non-Liability of Architectural Committee Members	
ARTICLE XII:	EASEMENTS	29
12.1	Owners: Easements of Enjoyment.	
12.2	Delegation of Use	
12.3	Recorded Easements	
12.4	Easements of Encroachment	
12.5	Party Walls	
12.6	Easements of Access.	
12.7	<u>Drainage and Utility Easements</u>	
	12.7.1 Improvements of Drainage Utility Easements Areas	
12.8	Rights and Duties Concerning Utility Easements.	
12.9	Driveway Easements	30
12.10	Disputes as to Sharing of Costs	
12.11	General Landscape Easement	
12.12	Grantor's Rights Incident to Construction	
12.13	Easements Deemed Created	31
12.14	Waterway Easements.	31
12.15	Reservation for Expansion.	31
12.16	Emergency Easement	
12.17	Maintenance Easements.	
12.18	Association's Responsibility	32
	DANG OF OR PECENDACTION	22
	: DAMAGE OR DESTRUCTION	
13.1	Master Association as Attorney in Fact.	
13.2	Estimate of Damages or Destruction	
13.3	Repair and Reconstruction.	
13.4	Funds for Repair and Reconstruction.	
13.5	Disbursement of Funds for Repair and Reconstruction.	
13.6	Decision Not to Rebuild	
13.7	<u>Damage or Destruction Affecting Building Lots.</u>	34
. D	CONTRIBUTE	251 4 1
	: CONDEMNATION	
	of Owners	
14.2	Condemnation; Distribution of Award; Reconstruction	33
ADTICI E VV.	RESOLUTION OF DISPUTES	36
ARTICLE AV:	RESOLUTION OF DISPUTES	
ARTICLE XVI	: MISCELLANEOUS	37
16.1	Term	
16.2	Amendment	
10.2	16.2.1 By Grantor.	
	16.2.2 By Owners	
	16.2.3 Effect of Amendment.	
16.3	Mortgage Protection.	

	16.4	Notices	37
	16.5	Enforcement and Non-Waiver.	38
		16.5.1 Right of Enforcement	38
		16.5.2 Violations and Nuisances	38
		16.5.3 Violation of Law.	38
		16.5.4 Remedies Cumulative	38
		16.5.5 Non-Waiver	38
	16.6	Use of Trademark	
	16.7	Interpretation	
		16.7.1 Restrictions Construed Together	
		16.7.2 Restrictions Severable	
		16.7.3 Singular Includes Plural	
		16.7.4 <u>Captions</u>	39
	16.8	Successors and Assigns.	
EXHIE			
	LEGAI	L DESCRIPTION OF PROPERTY	40

v

ARTICLE I: RECITALS

- acres, was approved in 2002 by the City of McCall for a maximum of 134 residential units. The property potentially subject to this Master Declaration of Covenants, Conditions and Restrictions for Aspen Ridge(this "Master Declaration") is the property legally described in Exhibit A attached hereto and made a part hereof which property consists of approximately 130 acres, is described as Aspen Ridge, Phase I, Phase II and Phase III which has not received final approval by the City of McCall, for the development of up to 244 residential units. The property described on Exhibit A may be made subject to this Master Declaration by Supplemental Declaration, and all property made subject to this Master Declaration shall be referred to as the "Property.' Grantor intends to develop the Property in multiple development Phases, as defined below. Each Phase shall be subject to this Master Declaration through a Supplemental Declaration.
- 1.2 Residential Development. Aspen Ridge is a residential development, which Grantor currently intends to develop in accordance with existing development approvals obtained by Grantor from the City of McCall, or any other development plan(s) for which Grantor may from time to time obtain approval (the "Development Plan"). The Property will be developed for single-family residential homes, including, without limitation, Cluster Homes, as defined below, and Condominiums, as defined below. The Property may contain parcels of Common Area, including, without limitation, streams and ponds, open space, landscaping, wildlife habitat, recreational facilities, roads, streets, drives, and other amenities and facilities.
- 1.3 <u>Purpose of Master Declaration</u>. The purpose of this Master Declaration is to set forth the basic restrictions, covenants, limitations; easements, conditions and equitable servitudes (collectively 'Restrictions") that will apply to the entire development and use of all portions of the Property. The Restrictions are designed to protect, enhance and preserve the value, amenities, desirability, and attractiveness of the Property; to ensure a well-integrated, high quality development; and to guarantee adequate maintenance of the Common Area and the Improvements located on the Property in a cost effective and administratively efficient manner.

ARTICLE II: DECLARATION

Grantor hereby declares that the Property, and each lot, parcel or portion thereof, is and/or shall be held, sold, conveyed, encumbered, hypothecated, leased, used, occupied and improved subject to the following terms, covenants, conditions, easements and restrictions, all of which are declared and agreed to be in furtherance of a general plan for the protection, maintenance, subdivision, improvement and sale of the Property, and to enhance the value, desirability and attractiveness of the Property. The terms, covenants, conditions, easements and restrictions set forth herein: shall run with the land constituting the Property, and with each estate therein, and shall be binding upon all persons having or acquiring any right, title or interest in the Property or any lot, parcel or portion thereof; shall inure to the benefit of every lot, parcel or portion of the Property and any interest therein; and shall inure to the benefit of and be binding upon Grantor, Grantor's successors in interest and each grantee or Owner and such grantee's or Owner's respective successors in interest, and may be enforced by Grantor, by any Owner or such Owner's successors in interest, or by the Master Association or any Local Association as hereinafter described.

ARTICLE III: DEFINITIONS

- 3.1 "Architectural Committee" shall mean the Architectural Committee created by Grantor of the Master Association pursuant to Article XI hereof.
- 3.2 "Articles" shall mean the Articles of Incorporation of an Association or other organizational or charter documents of an Association.
- 3.3 "<u>Assessments</u>" shall mean those payments required of Owners, Master Association Members, or Local Association Members, including Regular, Special and Limited Assessments of any Association, as further defined in this Master Declaration.
- 3.4 "Association" shall mean the Master Association and/or Local Association, whichever is appropriate in the context.
- 3.5 "Association Rules" shall mean those rules and regulations promulgated by a Association governing conduct upon and use of the Property under the jurisdiction or control of an Association, the imposition of fines and forfeitures for violation of Association Rules and regulations, and procedural matters for use in the conduct of business of an Association.
- 3.6 "Board" shall mean the Board of Directors or other governing board or individual, if applicable, of an Association.
- 3.7 "Building Envelope" shall mean the Building Envelope or area within a Building Lot where a residential structure and accessory structures shall be located, always subject to the prior written approval of the Architectural Committee.
- 3.8 "Building Lot" shall mean a lot within a Phase as specified or shown on any Plat and/or by Supplemental Declaration, upon which Improvements may be constructed.- For voting and membership purposes herein, "Building Lot" shall mean each single-family residential Building Lot including, without limitation, each Cluster Home or Condominium. Building Lot shall not include Common Area. Building Lot(s) are sometimes referred to herein, and sometimes referred in the Design Guidelines, as "homesite(s)."
 - 3.9 "Bylaws" shall mean the Bylaws of an Association.
- 3.10 "Cluster Homes" shall mean a development approach in which Building Lots are reduced in size and/or sited closer together in clusters. Cluster Homes may include zero lot line units, town homes, attached units and detached units.
- 3.11 "Common Area" shall mean any or all parcels of-Common Area or Local Common Area, whichever is appropriate in the context, and shall include, without limitation, all such parcels that are designated as private streets or drives, common open space, common landscaped areas, and waterways.
- 3.12 "Condominium" shall mean a condominium as defined in Idaho Code § 55-1501 et seq., as amended from time to time.
- 3.13 "<u>Design Guidelines</u>" shall mean the Design Guidelines and rules published and amended and supplemented from time to time as provided in such Design Guidelines.
 - 3.14 "First Mortgage" shall mean any Mortgage which is not subject to any lien or encumbrance

except liens for taxes or other liens which are given priority by statute.

- 3.15 "Grantor" shall mean Aspen Ridge Homeowners Association, Inc., an Idaho corporation, or its successor, in interest, or any person or entity to whom the rights under this Declaration are expressly transferred by Aspen Ridge Homeowners' Association, Inc. or its successor.
- 3.16 "Improvement" shall mean any structure, facility or system, or other improvement or object, whether permanent or temporary, which is erected, constructed or placed upon, under or in any portion of the Property, including, without limitation, residential structures, accessory buildings, fences, streets, drives, driveways, parking areas, sidewalks, bicycle paths, curbs, landscaping, walls, hedges, plantings, trees, wildlife habitat improvements, living and/or dead vegetation, rocks, signs, lights, mailboxes, electrical lines, pipes, pumps, ditches, waterways, recreational facilities, grading, road construction, utility improvements, removal of trees and other vegetation, plantings, and landscaping, and any new exterior construction or exterior improvement which may not be included in the foregoing. Improvement(s) does include both original improvements existing on the Property on the date hereof and all later changes and Improvements.
- 3.17 "<u>Limited Assessment</u>" shall mean a charge against a particular Owner and such Owner's Building Lot, directly attributable to the Owner, equal to the cost incurred by the Master Association or Local Association in connection with corrective action performed pursuant to the provisions of this Master Declaration or any Supplemental Declaration, including interest thereon as provided in this Master Declaration or a Supplemental Declaration.
- 3.18 "Local Association" shall mean any profit or not-for-profit Idaho corporation or unincorporated association, or the successors of any of them, organized and established by Grantor pursuant to the terms of this Master Declaration or a Supplemental Declaration. A Local Association shall have no right, title or interest in the name "Aspen Ridge," stylized or otherwise, or the logo in connection therewith.
- 3.19 "Local Association Board" shall mean the duly elected and qualified Board of Directors, or other governing board or individual, if applicable, of a Local Association.
- 3.20 "Local Common Area" shall mean all real property in which a Local Association holds an interest or which is held or maintained for the mutual use and benefit of such Local Association and its Members. Local Common Area may be established from time to time by Grantor on any portion of the Property by describing such an area on a recorded Plat, by granting or reserving it in a deed or other instrument, or by designating it as such in this Master Declaration or in any Supplemental Declaration. Local Common Area may include easement and/or license rights.
- 3.21 "Master Association" shall mean the Idaho profit or non-profit corporation, its successors and assigns, established by Grantor to exercise the powers and to carry out the duties set forth in this Master Declaration or any Supplemental Declaration. Grantor shall have the power, in its discretion, to name the Master Association the "AR Homeowners' Association, Inc.", or any similar name which fairly reflects its purpose. The Master Association shall have no right, title or interest in the name "Aspen Ridge," stylized or otherwise, or the logo in connection therewith.
- 3.22 "Master Declaration" shall mean this Master Declaration as it may be amended and supplemented from time to time.
- 3.23 "Member" shall mean each person or entity holding a membership in the Master Association. Where specific reference or the context so indicates, it shall also mean persons or entities holding membership in a Local Association.

- 3.24 "Mortgage" shall mean any mortgage, deed of trust, or other document pledging any portion of the Property or interest therein as security for the payment of a debt or obligation.
- 3.25 "Owner" shall mean the record owner, whether one or more persons or entities, including Grantor, holding fee simple interest of record to a Building Lot which is a part of the Property, and buyers under executory contracts of sale, but excluding those persons having such interest merely as security for the performance of an obligation, unless and until such person has acquired fee simple title pursuant to foreclosure or other proceedings.
 - 3.26 "Person" shall mean any individual, partnership, corporation or other legal entity.
- 3.27 "<u>Phase</u>" shall mean a defined portion of the Property which has been designated as a Phase by recorded Supplemental Declaration. Each Phase shall contain one or more Building Lots, and may, in Grantor's discretion, be managed to the extent permitted herein by a Local Association.
- 3.28 "Plat" shall mean any subdivision plat covering any portion of the Property as recorded at the office of the County Recorder, Valley County, Idaho, as the same may be amended by duly recorded amendments thereof.
- 3.29 "Project Documents" shall mean the basic documents creating and governing the Property including, without limitation, this Master Declaration, any Supplemental Declaration, Articles of Incorporation and Bylaws of an Association, the Association Rules, the Design Guidelines and any procedures, rules, regulations or policies adopted under such documents by an Association or the Architectural Committee.
- 3.30 "Property" shall mean those portions of the property described on Exhibit A subjected to this Master Declaration by recorded Supplemental Declaration, including, without limitation, each lot, parcel and portion thereof and interest therein.
- 3.31 "Recreational Facilities" shall mean the Recreational Facilities or amenities located on the Property from time to time.
- 3.32 "Regular Assessment" shall mean the portion of the cost of maintaining, improving, repairing, managing and operating the Common Area and all Improvements located thereon, and the other costs and expenses incurred to conduct the business and affairs of an Association which is levied against the properly of each Owner to the Master Association, or applicable Local Association, pursuant to the terms hereof or the terms of this Master Declaration or a Supplemental Declaration.
- 3.33 "Special Assessment" shall mean the portion of the costs of the capital improvements or replacements, equipment purchases and replacements or shortages in Regular Assessments which are authorized to be paid to the Master Association, or applicable Local Association, pursuant to the provisions of this Master Declaration or a Supplemental Declaration.
- 3.34 "Supplemental Declaration" shall mean any Supplemental Declaration including additional covenants, conditions and restrictions that might be adopted with respect to any Phase or any portion of the Property.
- 3.35 "<u>Waterway</u>" shall mean any surface water amenity, including, without limitation, any lake, pond, channel, slough, stream, or reservoir, natural or artificial, which is located on the Property.

ARTICLE IV: GENERAL AND SPECIFIC RESTRICTIONS

4.1 <u>Improvements - Generally</u>. All Improvements are to be designed, constructed and used in such a manner as to promote compatibility between the types of use contemplated by this Master Declaration. Specific design, and construction guidelines are contained in the Aspen Ridge Design Guidelines, described further in Article XI below (the "Design Guidelines"), which Design Guidelines may be amended from time to time as provided in the Design Guidelines. The Design Guidelines and the general instructions set forth in this Master Declaration shall govern the right of a person or Owner to construct, reconstruct, refinish, remove, add, alter or maintain any Improvement upon, under or above the Property, and to make or create any excavation or fill on the Property, or make any change in the natural or existing surface contour or drainage, or install any utility line or conduit on, under or over the Property, including, without limitation, any Building Lot.

All Building Lots shall be used exclusively for residential purposes. No Building Lot shall be improved except with residential structures and accessory structures as permitted under the Design Guidelines. A Building Lot may contain more than one residential structure as long as such residential structures are in compliance with the Master Declaration and the Design Guidelines and applicable law. No Improvements which will be visible above ground or which will ultimately affect the visibility of any above ground Improvement shall be built, erected, placed or materially altered on or removed from the Property unless and until the building plans, specifications, and plot plan have been reviewed in advance by the Architectural Committee and the same have been approved in writing. This Master Declaration is not intended to serve as authority for the Architectural Committee to control the interior layout or design of residential structures except to the extent incidentally necessitated by use, size and height restrictions. This Master Declaration is intended to serve as authority for the Architectural Committee to use its judgment to see that all Improvements conform and harmonize as to external design, quality and type of construction, architectural character, materials, color, location on the Property, height, grade and finished ground elevation, natural conditions, landscaping, and all aesthetic considerations as set forth in this Master Declaration and in the Design Guidelines.

An applicable Association, after reasonable notice to the offender and/or to the Owner, may remove any Improvement constructed, reconstructed, refinished, removed, added, altered or maintained in violation of this Master Declaration and/or the Design Guidelines and the Owner of the Improvements shall immediately reimburse the applicable Association for all expenses incurred with such removal. Each violation bf this Master Declaration and the Design Guidelines is hereby declared to be and to constitute a nuisance, and every public or private remedy allowed for such violation by law or equity against a Class A Member shall be applicable.

Exterior Maintenance; Owner's Obligations. No Improvement shall be permitted to fall into disrepair, and each Improvement shall at all times be kept in good condition and repair. In the event that any Owner shall permit any Improvement, including trees and landscaping, which is the responsibility of such Owner to maintain, to fall into disrepair so as to create a dangerous, unsafe unsightly or unattractive condition, or damages property or facilities on or adjoining their Building Lot which would otherwise be an Associations' responsibility to maintain, the Board of the applicable Association of which such Owner is a Member (or the Board of the Master Association if the applicable Association fails to act or if no other applicable Association exists), upon thirty (30) days prior written notice to the Owner of such property, shall have the right to correct such condition, and to enter upon such Owner's Building Lot for the purpose of doing so, and such Owner shall promptly reimburse the applicable Association for the cost thereof. Such cost shall be a Limited Assessment and shall create a lien enforceable in the same manner as other Assessments as set forth herein. The Owner of the offending property shall be personally liable, and such Owner's property may be subject to a mechanic's lien for all costs and expenses incurred by the Association in taking such corrective

acts, plus all costs incurred in collecting the amounts due. Each Owner shall pay all amounts due for such work within ten (10) days after receipt of written demand therefor, or the amounts may, at the option of the Board, be added to the amounts payable by such Owner as Regular Assessments.

- 4.3 <u>Landscaping</u>. The Architectural Committee shall adopt guidelines regulating landscaping permitted and required. In the event that any Owner shall fail to install and maintain landscaping in conformance with such guidelines, or shall allow such Owner's landscaping to deteriorate to a dangerous, unsafe, unsightly or unattractive condition, the Board of the applicable Association of which such Owner is a Member (or the Board of the Master Association if the applicable Association fails to act or if no other applicable Association exists), upon thirty (30) days' prior written notice to such Owner, shall have the right to correct such condition and to enter upon such Owner's properly for the purpose of doing so, and such Owner shall promptly reimburse the applicable Association for the cost thereof. Such cost shall be a Limited Assessment and shall create a lien enforceable in the same manner as other Assessments as set forth herein.
- 4.4 Nuisances. No rubbish or debris of any kind shall be placed or permitted to accumulate anywhere upon the Property, including the Common Area or vacant Building Lots, and no odor shall be permitted to arise therefrom so as to render the Property or any portion thereof unsanitary, unsightly, offensive or detrimental to the Property or to its occupants, or to any other property in the vicinity thereof or to its occupants. No business or home occupation, no noise, no exterior fires, no obstructions of pedestrian walkways, no unsightliness, or other nuisance shall be permitted to exist or operate upon any portion of the Property so as to be offensive or detrimental to the Property or to its occupants or to other property in the vicinity or to its occupants, as determined by the Board of the applicable Association, in its reasonable judgment, or in violation of any state or local law or ordinance. Without limiting the generality of any of the foregoing, no whistles, bells or other sound devices (other than security devices used exclusively for security purposes which have been approved by the Master Association), flashing lights or search lights, shall be located, used or placed on the Property without the prior written approval of the applicable Association. No unsightly articles shall be permitted to remain on any Building Lot so as to be visible from any other portion of the Property. Without limiting the generality of the foregoing, refuse, garbage, trash, equipment, gas canisters, propane gas tanks, heat pumps, compressors, containers, lumber, firewood, grass, shrub or tree clippings, plant ways, metals, bulk material, scrap shall be kept at all times in such containers and in areas approved by the Architectural Committee. No clothing or fabric shall be hung, dried or aired in such a way as to be visible to other property.
- 4.5 <u>No Hazardous Activities</u>. No activities shall be conducted on the Property, and no Improvements constructed on any property which are or might be unsafe or hazardous to any person or property.
- 4.6 No Mining or Drilling. No portion of the Property shall be used for the purpose of blasting, mining, quarrying, drilling, boring or exploring for or removing water, oil, gas or other hydrocarbons, minerals, rocks, stones, sand, gravel or earth. This paragraph shall not prohibit exploratory drilling or coring which is necessary to construct Improvements.
- 4.7 <u>Insurance Rates</u>. Nothing shall be done or kept on any Building Lot which will increase the rate of insurance on any other portion of the Property without the approval of the Owner of such other portion, nor shall anything be done or kept on the Property or a Building Lot which would result in the cancellation of insurance on any property owned or managed by any such Association or which would be in violation of any law.
- 4.8 <u>Vehicles</u>. The use of all vehicles, including, without limitation, trucks, automobiles, bicycles, motorcycles, recreational vehicles, motor coaches, campers, trailers, snowmobiles, aircraft,

boats, shall be subject to the Project Documents, which prohibit or limit the use thereof within the Property. No on-street parking shall be permitted except where expressly designated for parking use. This restriction, however, shall not be deemed to prohibit commercial and construction vehicles, in the ordinary course of business, from making deliveries or otherwise providing service to the Property or for construction of Improvements by Grantor or Owners; provided, however, that such use shall not unreasonably bother or constitute a nuisance to others as determined by the Board of the Master Association in its reasonable judgment. Vehicles parked shall not extend into any sidewalk or bicycle path or pedestrian path. No motorized vehicle or device shall be permitted on any Waterway unless such vehicle is engaged in an emergency procedure, or as provided elsewhere in the Project Documents. No abandoned or inoperable, oversized, dilapidated or unrepaired and unsightly vehicles or similar equipment such as snow removal equipment, garden maintenance equipment and all other unsightly equipment and machinery shall be placed upon any portion of the Property including, without limitation, streets, parking areas and driveways, unless the same are enclosed by a structure concealing them from view in a manner approved by the Architectural Committee. To the extent possible, garage doors shall remain closed at all times. "Abandoned or inoperable vehicle" shall be defined as any vehicle which has not been driven under its own propulsion for a period of three (3) weeks or longer; provided, however, this shall not include vehicles parked by owners while on vacation. "Oversized" vehicles shall be defined as vehicles which are too high to clear the entrance to a residential garage.

- Animals/Pets. No animals, birds, insects, pigeons, poultry or livestock shall be kept on the Property. This paragraph is not intended to prohibit the keeping of domesticated dogs, domesticated cats, and other household pets which do not unreasonably bother or constitute a nuisance to others as determined by the Board of the applicable Association, in its reasonable judgment, and are kept in compliance with the laws and ordinances of the City of McCall. Without limiting the generality of the foregoing, consistent and/or chronic barking by dogs shall be considered a nuisance. Each dog in Aspen Ridge shall be subject to all "leash laws" of the City of McCall when such animal is off the premises of its owner. Animal structures are governed by the Design Guidelines.
- 4.10 <u>No Temporary Structures</u>. No house trailer, mobile home, tent (other than for short term individual use), shack or other temporary building, improvement or structure shall be placed upon any portion of the Property, except temporarily as may be required by construction activity undertaken on the Property.
- 4.11 <u>Drainage</u>. There shall be no interference with the established drainage pattern over any portion of the Property, unless an adequate alternative provision is made for proper drainage and is first approved in writing by the Architectural Committee. For the purposes hereof, "established" drainage is defined as the system of drainage, whether natural or otherwise, which exists at the time the overall grading of any portion of the Property is completed by Grantor, or that drainage which is shown on any plans approved by the Architectural Committee, which may include drainage from Common Area over any Building Lot in the Property.
- 4.12 <u>Grading</u>. The Owner of any Building Lot within the Property in which grading or other work has been performed pursuant to a grading plan approved under applicable provisions of McCall City Code or by the Architectural Committee, shall maintain and repair all graded surfaces and erosion prevention devices, retaining walls, drainage structures, means or devices which are not the responsibility of any public agency, and plantings and ground cover installed or completed thereon. Such requirements shall be subject to Regular, Special, and Limited Assessments provided for herein.
- 4.13 <u>Water Supply Systems</u>. No separate or individual water supply system. regardless of the proposed use of the water to be delivered by such system, shall be permitted on any Building Lot unless such system is designed, located, constructed and equipped in accordance with the requirements, standards and recommendations of the Architectural Committee and all governmental authorities having jurisdiction.

- 4.14 <u>Sewage Disposal Systems</u>. No individual sewage disposal system shall be used on the Property. Each Owner shall connect the appropriate facilities on such Owner's Building Lot to the McCall Sewer System and pay all charges assessed therefor.
- 4.15 <u>Water Rights Appurtenant to Subdivision Lands</u>. Within 120 days of the date of the recording of this Master Declaration, Grantor shall transfer from the Property subject to this Master Declaration, and within the boundaries of an irrigation entity, as defined in said Section 31 -3805, Idaho Code, all water rights and assessment obligations appurtenant to the Property to the Master Association.
- 4.16 <u>Energy Devices, Outside</u>. No energy production devices, including, without limitation, generators of any kind and solar energy devices, shall be constructed or maintained on any portion of the Property without the written approval of the Architectural Committee, except for heat pumps shown in the plans approved by the Architectural Committee. This paragraph shall not apply to passive solar energy systems incorporated into the approved design of a residential structure.
- 4.17 <u>Signs</u>: No signs of any kind, including, without limitation, "for sale" signs, shall be displayed to the public view on or from any portion of the Property except those signs approved by the Architectural Committee, or signs of Grantor or its representatives, agents, employees or assigns, or signs required by law.
- 4.18 <u>Antennae</u>. No exterior radio antenna, television antenna, satellite dish antenna or other antenna of any type shall be erected or maintained on the Property unless it is located or screened in a manner acceptable to the Architectural Committee.
- 4.19 <u>No Further Subdivision</u>. No Building Lot may be further subdivided unless expressly approved by Grantor.
- 4.20 <u>Leasing</u>. The Owner of a Building Lot shall have the right to Lease such Building Lot, subject to the following conditions: 1) all leases shall be in writing; 2) the lease shall be specifically subject to the Project Documents, and any failure of a tenant to comply with the Project Documents shall be a default under the Lease; and, 3) the Owner shall be liable for any violation of the Project Documents committed by the Owner's tenant, without prejudice to the Owner's right to collect any sums paid by the Owner on behalf of the tenant.
- 4.21 <u>Interval Interests</u>. Grantor may create, declare, and sell, in accordance with the Project Documents, interval licenses or interval ownership interests (sometimes referred to as interval interest). Grantor's creation, declaration and sale of such interval interest must comply with the Project Documents and with the provisions of all laws, regulations, ordinances and other governmental and quasi-governmental regulations. Grantor shall, prior to the sale of such interval interest, record in the official records of Valley County, Idaho, a declaration of such interval interest.
- 4.22 <u>Grantor Right of Development</u>. Nothing contained herein shall limit the right of Grantor to subdivide or resubdivide any portion of the Property, to grant licenses, to reserve rights-of-way and easements with respect to Common Area to utility companies, public agencies or others, or to complete excavation, grading and construction of Improvements to and on any portion of the Property owned by Grantor, or to after the foregoing and its construction plans and designs, or to construct such additional Improvements as Grantor deems advisable in the course of development of the Property so long as any Building Lot in the Property remains unsold. Such right shall include but shall not be limited to, erecting, constructing and maintaining on the Property such structures and displays as may be reasonably necessary for the conduct of Grantor's business of completing the work and disposing of -the same by sales lease or otherwise. Grantor shall have the right at any time prior to acquisition of title to a Building Lot by a purchaser from Grantor to grant,

establish and/or reserve on that Building Lot additional licenses, reservations and rights-of-way to Grantor, to utility companies, or to others as may from time to time be reasonably necessary to the proper development and disposal of the Property. Grantor may use any structures owned by Grantor on the Property as model home complexes or real estate sales or leasing offices. Grantor need not seek or obtain Master Association, Local Association or Architectural Committee approval of any Improvement constructed or placed by Grantor on any portion of the Property owned by Grantor. The rights of Grantor hereunder may be assigned by Grantor to any successor in interest in connection with Grantor's interest in any portion of the Property, by an express written assignment recorded in the Office of the Valley County Recorder.

Grantor, in Grantor's sole discretion, and with the approval of the City of McCall, may amend and modify the Development Plan; Any development plans or schemes for the Property in existence prior to or following the effective date of this Master Declaration are subject to change at any time by Grantor, and impose no obligation on Grantor as to how the Property is to be developed or improved. By acceptance of a deed to any property in Aspen Ridge, each Owner of such property thereby acknowledges and agrees the development plans and schemes for the property described on Exhibit A may be amended, modified or changed in Grantor's sole discretion.

No provision of this Master Declaration shall be construed as to prevent or limit Grantor's right to complete development of the Property and to construct improvements thereon, nor Grantor's right to maintain model homes, construction, sales or leasing offices or similar facilities on any portion of the Property, including the Common Area or any public right-of-way, nor Grantor's right to post signs incidental to construction, sales or leasing. At all times, and under all circumstances, Grantor shall not be required to obtain any consent or approval from any Owner or Owners or the Master Association or any Local Association or Architectural Committee in order for Grantor to complete development of the Property and to construct improvements thereon.

4.23 <u>Compliance with Laws</u>. Subject to the rights of reasonable contest, each Owner shall promptly comply with the provisions of all applicable laws, regulations, ordinances and other governmental or quasi-governmental regulations with respect to all or any portion of the Property, including, without imitations, any and all portions of the Property subject to wetlands regulation by the U.S Army Corps of Engineers.

ARTICLE V: AR HOMEOWNERS' ASSOCIATION, INC.

- Organization of Aspen Ridge Homeowners' Association, Inc. AR Homeowners' Association, Inc. (the "Master Association") shall be initially organized by Grantor as an Idaho non-profit corporation under the provisions of the Idaho Code relating to general non-profit corporations and shall be charged with the duties and invested with the powers prescribed by law and set forth in the Project Documents. Neither the Articles nor the Bylaws shall be amended or otherwise changed or interpreted so as to be inconsistent with this Master Declaration. Grantor may, in its discretion, grant to the Master Association a revokable, non-exclusive license to use the name "Aspen Ridge." Each Owner shall abide by and benefit from the provisions, covenants, conditions and restrictions contained in the Project Documents.
- 5.2 <u>Membership</u>. Each Owner, by virtue of being an Owner and for so long as such ownership is maintained, shall be a Member of the Master Association, and no Owner, except Grantor, shall have more than one membership in the Master Association. Memberships in the Master Association shall be appurtenant to the Phase, Building Lot or other portion of the Property owned by such Owner. The memberships in the Master Association shall not be transferred, pledged, assigned or alienated in any way except upon the transfer of Owner's title and then only to the transferee of such title. Any attempt to make a prohibited membership transfer shall be void and will not be reflected on the books of the Master Association.
- 5.3 Voting. Voting in the Master Association shall be carried out by Members who shall cast the votes attributable to the Building Lot which they own, or attributable to the Building Lots owned by Grantor. The number of votes any Member may cast on any issue is determined by the number of Building Lots which the Member, including Grantor, owns. When more than one person holds an interest in any Building Lot, all such persons shall be Members but shall share the vote, or fractional vote, if applicable, attributable to-the Building Lot. For voting purposes, the Master Association shall have two (2) classes of Members as described below.
 - 5.3.1 <u>Class A Members</u>. Owners other than Grantor shall be known as Class A Members. Each Class A Member shall be entitled to one vote for each Building Lot. Any Supplemental Declaration may provide that a Condominium shall have a fractional vote of less than one.
 - 5.3.2 <u>Class B Members</u>. Grantor shall be known as the Class B Member, and shall be entitled to 660 votes (that is 5 votes for each of the 132 approved Building Lots) less 5 votes for each Building Lot owned by someone other than Grantor. The Class B Member shall cease to be a voting Member in the Master Association on the earlier of: when the Class B Member holds fewer than 40 votes; or twenty (20) years after the date of this Master Declaration is recorded in the official records of Valley County.

The vote, or fractional vote, if applicable, for each Building Lot shall be exercised as the Owners thereof among themselves determine. In the event that joint Owners are unable to agree among themselves as to how their vote or votes shall be cast, they shall lose their right to vote on the matter being put to a vote. When an Owner casts a vote, it will thereafter be presumed conclusively for all purposes that such Owner was acting with authority and consent of all joint Owners of the Building Lot(s) from which the vote derived. The right to vote may not be severed or separated from the ownership of the Building Lot to which it is appurtenant, except that any Owner may give a revocable proxy, or may assign such Owner's right to vote to a lessee, mortgagee, beneficiary or contract purchaser of the Building Lot concerned, for the term of the lease, mortgage, deed of trust or contract. Any sale, transfer or conveyance of such Building Lot to a new Owner shall operate automatically to transfer the appurtenant voting right to the Owner, subject to any assignment of the right to vote to a lessee, mortgagee, or beneficiary as provided herein.

- Meetings of Master Association. Each year the Master Association shall hold at least one 5.4 meeting of the Members, according to the schedule for such meetings established by the Bylaws. Only Members shall be entitled to attend Master Association meetings, and all other persons may be excluded. When more than one person holds an interest in any Building Lot, all such persons shall be Members but only one Member with an interest in such Building Lot shall attend Master Association meetings. Notice for all Master Association meetings, regular or special, shall be given by regular mail to all Members, and any person in possession of a Building Lot, not less than ten (10) days nor more than thirty (30) days before the meeting and shall set forth the place, date and hour of the meeting and the nature of the business to be conducted. All meetings shall be held within the Property or as close thereto as practical at a reasonable place selected by the Board. The presence at any meeting in person of the Class B Member where there is such a Member, and of the Members representing Owners holding at least thirty percent (30%) of the total votes of all Members, shall constitute a quorum. If any meeting cannot be held because a quorum is not present, the Members present may adjourn the meeting to a time not less than ten (10) days nor more than thirty (30) days from the time the original meeting was scheduled, without notice other than announcement at the meeting. At such second meeting, the presence of the Class B Member, where there is such a Member, and of the Members holding at least ten percent (10%) of the total votes of all Members, shall constitute a quorum.
- 5.5 <u>Board of Directors and Officers</u>. The affairs of the Master Association shall be conducted and managed by a Board of Directors (the "Board") and such officers as the Board may elect or appoint, in accordance with the Articles and Bylaws, as the same may be amended from time to time. The Board of the Master Association shall be elected in accordance with the provisions set forth in the Bylaws.

5.6 Power and Duties of the Master Association.

- 5.6.1 <u>Powers</u>. The Master Association shall have all the powers of a corporation organized under the general corporation laws of the State of Idaho subject only to such limitations upon the exercise of such powers as are expressly set forth in the Project Documents. The Master Association shall have the power to do any and all lawful things which may be authorized, required or permitted to be done by the Master Association under Idaho law and to do and perform any and all acts which may be necessary to, proper for, or incidental to the proper management and operation of the Common Area and the Master Declaration's other assets, including water rights when and if received from Grantor, and the performance of the other responsibilities herein assigned, including without limitation:
- 5.6.1.1 <u>Assessments</u>. The power to levy Assessments on any Owner or any portion of the Property and to force payment of such Assessments, all in accordance with the provisions of this Master Declaration.
- 5.6.1.2 <u>Right of Enforcement</u>. The power and authority from time to time in its own name, on its own behalf, or on behalf of any Owner who consents thereto, to commence and maintain actions and suits to restrain and enjoy any breach or threatened breach of the Project Documents, and to enforce by injunction or otherwise, all provisions hereof.
- 5.6.1.3 <u>Delegation of Powers</u>. The authority to delegate its power and duties to committees, officers, employees, or to any person, firm or corporation to act as manager, and to contract for the maintenance, repair, replacement and operation of the Common Area. Neither the Master Association nor the members of its Board shall be liable for any omission or improper exercise by the manager of any such duty or power so delegated.
 - 5.6.1.4 <u>Association Rules</u>. The power to adopt, amend and repeal by majority

vote of the Board such rules and regulations as the Master Association deems reasonable. The Master Association may govern the use of the Common Area by the Owners, their families, invitees, licensees, lessees or contract purchasers, including, without limitation, the use of Common Area for organized recreational activities; provided, however, that any Association Rules shall apply equally to all Owners and shall not be inconsistent with this Master Declaration, the Articles or the Bylaws. A copy of the Association Rules as they may from time to time be adopted, amended or repealed, shall be mailed or otherwise delivered to each Owner. Upon such mailing or delivery, the Association Rules shall have the same force and effect as if they were set forth in and were a part of this Master Declaration. In the event of any conflict between such Association Rules and any other provisions of this Master Declaration, or the Articles or the Bylaws, the provisions of the Association Rules shall be deemed to be superseded by the provisions of this Master Declaration, the Articles or the Bylaws to the extent of any such inconsistency.

- 5.6.1.5 <u>Emergency Powers</u>. The power, exercised by the Master Association or by any person authorized by it, to enter upon any portion of the Property (but not inside any building constructed thereon) in the event of any emergency involving illness or potential danger to life or property or when necessary in connection with any maintenance or construction for which the Master Association is responsible. Such entry shall be made with as little inconvenience to the Owner as practicable, and any damage caused thereby shall be repaired by the Master Association.
- 5.6.1.6 <u>Licenses Easements and Rights-of-Way</u>. The power to grant and convey to any third party such licenses, easements and rights-of-way in, on or under the Common Area as may be necessary or appropriate for the orderly maintenance, preservation and enjoyment of the Common Area, and for the preservation of the health, safety, convenience and the welfare of the Owners, for the purpose of constructing, erecting, operating or maintaining:
 - 5.6.1.6.1 Underground lines, cables, wires, conduits or other devices for the transmission of electricity or electronic signals for lighting, heating, power, telephone, television or other purposes, and the above ground lighting stanchions, meters, and other facilities associated with the provisions of lighting and services;
 - 5.6.1.6.2 Public sewers, storm drains, water drains and pipes, water supply systems, sprinkling systems, heating and gas lines or pipes, and any similar public or quasi-public improvements or facilities; and
 - 5.6.1.6.3 Mailboxes and sidewalk abutments around such mailboxes or any service facility, berm, fencing and landscaping abutting common areas, public and private streets or land conveyed for any public or quasi-public purpose including, without limitation, bicycle pathways.

The right to grant such licenses, easements and rights-of-way are hereby expressly reserved to the Master Association and may be granted at any time prior to twenty-one (21) years after the death of the issue of the individuals executing this Master Declaration on behalf of Grantor who are in being as of the date hereof.

5.6.2 <u>Duties</u>. In addition to duties necessary and proper to carry out the power delegated to the Master Association by the Project Documents, the Development Plan, the Golf Course Agreement, and the Operation and Maintenance Agreement, without limiting the generality thereof, the Master Association or its agent, if any, shall have the authority and the obligation to conduct all

business affairs of the Master Association and to perform, without limitation, each of the following duties:

- 5.6.2.1 Operation and Maintenance of Common Area. Operate, maintain, and otherwise manage or provide for the operation, maintenance and management of the Common Area (other than Local Common Area), including the repair and replacement of property damaged or destroyed by casualty loss. All Waterways shall be maintained in accordance with sound hydrological principles, with particular attention to the protection and husbandry of the wildlife habitat. The Master Association shall, at Grantor's sole discretion, operate and maintain all properties owned by Grantor which are designated by Grantor for temporary or permanent use by Members of the Master Association;
- 5.6.2.2 Reserve Account. Establish and fund a reserve account with a reputable banking institution or savings and loan association or title insurance company authorized to do business in the State of Idaho, which reserve account shall be dedicated to the costs of repair, replacement, maintenance and improvement of the Common Area;
- 5.6.2.3 <u>Maintenance of Berms, Retaining Walls and Fences</u>. Maintain, if any, the berms, retaining walls, fences and water amenities within and abutting Common Area:
- 5.6.2.4 Taxes and Assessments. Pay all real and personal property taxes and Assessments separately levied against the Common Area or against the Property, the Master Association and/or any other property owned by the Master Association. Such taxes and Assessments may be contested or compromised by the Master Association, provided, however, that such taxes and Assessments are paid or a bond insuring payment is posted prior to the sale or disposition of any property to satisfy the payment of such taxes and Assessments. In addition, the Master Association shall pay all other federal, state or local taxes, including income or corporate taxes levied against the Master Association, in the event that the Master Association is denied the status of a tax exempt corporation;
- 5.6.2.5 <u>Water and Other Utilities</u>. Acquire, provide and/or pay for water, sewer, garbage disposal, refuse and rubbish collection, electrical, telephone and gas and other necessary services for the Common Area, and to manage for the benefit of Aspen Ridge all water rights and rights to receive water held by the Master Association, whether such rights are evidenced by license, permit, claim, stock ownership or otherwise.
- 5.6.2.6 <u>Insurance</u>. Obtain insurance from reputable insurance companies authorized to do business in the State of Idaho, and maintain in effect any insurance policy the Board deems necessary or advisable, and to the extent possible to obtain, including, without limitation the following policies of insurance:
 - 5.6.2.6.1 Fire insurance including those risks embraced by coverage of the type known as the broad form "All Risk" or special extended ,coverage endorsement on a blanket agreed amount basis for the full insurable replacement value of all Improvements, equipment and fixtures located within the Common Area.
 - 5.6.2.6.2 Comprehensive public liability insurance insuring the Board, the Master Association, Grantor, and the individual grantees, tenants-, agents and employees, invitees and guests of each of the foregoing against any liability incident

to the ownership and/or use of the Common Area, Limits of liability of such coverage shall be as follows: Not less than One Million Dollars (\$1,000,000) per person and One Million Dollars (\$1,000,000) per occurrence with respect to personal injury or death, and One Million Dollars (\$1,000,000) per occurrence with respect to property damage;

- 5.6.2.6.3 Full coverage directors' and officers' liability insurance with a limit of at least Two Hundred Fifty Thousand Dollars (\$250,000).
- 5.6.2.6.4 Such other insurance, including motor vehicle insurance and worker's compensation insurance, to the extent necessary to comply with all applicable laws and indemnity, faithful performance, fidelity and other bonds as the Board shall deem necessary or required to carry out the Master Association functions or to insure the Master Association against any loss from malfeasance or dishonesty of any employee or other person charged with the management or possession of any Master Association funds or other property;
- 5.6.2.6.5 The Master Association shall be deemed trustee of the interests of all Owners in connection with any insurance proceeds paid to the Master Association under such policies, and shall have full power to receive such Owner's interests in such proceeds and to deal therewith; and
- 5.6.2.6.6 Insurance premiums for the above insurance coverage shall be deemed a common expense to be included in the Regular Assessments levied by the Master Association.
- 5.6.2.7 <u>Rule Making</u>. Make, establish, promulgate, amend and repeal such Association Rules as the Board shall deem advisable;
- 5.6.2.8 <u>Newsletter</u>. If it so elects, prepare and distribute a newsletter on matters of general interest to Master Association Members, the cost of which shall be included in Regular Assessments;
- 5.6.2.9 <u>Architectural Committee</u>. Appoint and remove members of the Architectural Committee, subject to the provisions of this Master Declaration; and
- 5.6.2.10 Enforcement of Restrictions and Rules. Perform such other acts, whether or not expressly authorized by this Master Declaration, as may be reasonably advisable or necessary to enforce any of the provisions of the Project Documents, the Development Plan, the Golf Course Agreement, the Operation and Maintenance Agreement, and any and all laws, ordinances, rules and regulations of the City of McCall and Valley County. Also including, without limitation, the recordation of any claim of lien with the Valley County Recorder, as more fully provided herein.
- 5.7 <u>Budgets and Financial Statements</u>. Financial statements for the Master Association shall be prepared regularly and copies shall be distributed to each Member of the Master Association as follows:
 - 5.7.1 A pro forma operating statement or budget: for each fiscal year shall be distributed not less than sixty (60) days before the beginning of each fiscal year. The operating statement shall include a schedule of Assessments received and receivable.

- 5.7.2 Within-ninety (90) days after the close of each fiscal year, the Master Association shall cause to be prepared and delivered to each Owner, a balance sheet as of the last day of the Master Association's fiscal year and annual operating statements reflecting the income and expenditures of the Master Association for its last fiscal year. Copies of the balance sheet and operating statement shall be distributed to each Member within ninety (90) days after the end of each fiscal year.
- Manager. The Master Association may employ or contract for the services of a professional manager, provided that no such employment shall be by a contract having a term of more than three (3) years, and each such contract shall be subject to cancellation by the Master Association on a ninety (90) days or less prior notice without cause and without payment of a termination fee. The professional manager so employed or contracted with shall not have the authority to make expenditures chargeable against the Master Association except upon specific prior approval and direction by the Board. The Board shall not be liable for any omission or improper exercise by such a professional manager of any such duty, power or function so delegated by written instrument executed by or on behalf of the Board.
- 5.9 <u>Personal Liability</u>. No Member of the Board, or member of any committee of the Master Association, or any officer of the Master Association, or Grantor, or the manager, if any, shall be personally liable to any Owner, or to any other party, including the Master Association, for any damage, loss or prejudice suffered or claimed on the account of any act, omission, error or negligence of the Master Association, the Board, the manager, if any, or any officer, committee, or other representative or employee of the Master Association, Grantor, or the Architectural Committee, provided that such person, upon the basis of such information as may be possessed by such person, has acted in good faith without willful or intentional misconduct.

ARTICLE VI: LOCAL ASSOCIATIONS

- 6.1 <u>Creation by Grantor</u>. Grantor may create Local Associations as profit or non-profit corporations under the provisions of the Idaho Code relating to corporations, or Grantor may create such Local Association as any unincorporated entity which Grantor deems appropriate. Grantor may, in its discretion, create a Local Association by means of a Supplemental Declaration, or create such Association by means of separate instruments, and may, in its discretion, grant to such Local Association a revokable, non-exclusive license to use the name "Aspen Ridge."
- 6.2 <u>Members of Local Associations</u>. Where a Local Association is created, the Members thereof shall be all the Owners of Building Lots, including Grantor while it remains an Owner, in the respective Phases designated in the applicable Supplemental Declaration. Memberships may be transferred only as specified in paragraph 5.2 for the Master Association. Members of a Local Association shall also be Members of the Master Association.
- 6.3 <u>Voting in Local Associations</u>. Each Local Association shall have two (2) classes of voting memberships, and the number of votes each Member may cast on a single vote will be determined according to the number of Building Lots existing on that portion of the Property the Member owns, in the same manner and amounts as votes are allocated to Members in paragraph 5.3 for the Master Association.
- 6.4 <u>Meetings of Local Association</u>. Each year the Local Association shall hold at least one meeting of the Members in the same manner as specified in paragraph 5.4 for the Master Association.
- 6.5 Management, Powers and Duties. Each such Local Association, if any, shall be managed by a Board of Directors and officers in the same manner as specified in paragraph 5.5 for the Master Association, shall have the same powers and duties with respect to its Members or the property owned, managed or maintained by it, including levying Assessments, adopting rules and regulations, granting easements, licenses and rights-of-way, payment of expenses, taxes, Assessments, utility charges, insurance premiums and the preparation and distribution of budgets and financial statements as are provided in paragraph 5.6 for the Master Association, except as modified herein or as modified by a Supplemental Declaration. Each such Local Association may certify to the Master Association the amount of such Assessments and charges for collection. The Board, Member, Committee, officers, Grantor, or the manager, if any, shall be free of personal liability as to the Local Association in the same manner as described in paragraph 5.9 for the Master Association.

ARTICLE VII: RIGHTS TO COMMON AREAS

- 7.1 <u>Use of Common Area</u>. Every Owner shall have a right to use each parcel of the Common Area, and to the extent permitted by any Supplemental Declaration or other instrument, shall have a right to use each parcel of Local Common Area owned and/or managed by a Local Association of which such Owner is a Member, which right shall be appurtenant to and shall pass with the title to every Building Lot subject to the following provisions:
 - 7.1.1 The right of an Association holding or controlling such Common Area to levy and increase Assessments;
 - 7.1.2 The right of such Association to suspend the voting rights and rights to use of, or interest in, Common Area by an Owner for any period during which any Assessment or charge against such Owner's Building Lot remains unpaid; and for a period not to exceed sixty (60) days for any infraction of the Association Rules;
 - 7.1.3 The right of an Association to dedicate or transfer all or any part of the Common Area to any public agency, authority or utility for such purposes and subject to such conditions as may be permitted by the Project Documents and agreed to by the Members; and
 - 7.1.4 The right of such Association to prohibit the construction of structures or Improvements on all Common Areas.
- 7.2 <u>Designation of Common Area</u>. Grantor shall designate and reserve Common Area, and Local Common Area in the Master Declaration, Supplemental Declarations and/or recorded Plats, deeds or other instruments and/or as otherwise provided herein.
- 7.3 <u>Delegation of Right to Use</u>. Any Owner may delegate, in accordance with the Project Documents, such Owner's right of enjoyment to the Common Area or the Local Common Area, to the members of such Owner's family in residence, and such Owner's tenants or contract purchasers who reside on such Owner's Building Lot. Only Grantor or an Association shall have the right to delegate the right of enjoyment to the Common Area or the Local Common Area, to the general public, and such delegation to the general public shall be for a fee set by Grantor or Association.
- 7.4 <u>Damages</u>. Each Owner shall be fully liable for any damage to any Common Area which may be sustained by reason of the negligence or willful misconduct of the Owner, such Owner's resident tenant or contract purchaser, or such Owner's family and guests, both minor and adult. In the case of joint ownership of a Building Lot the liability of such Owners shall be joint and several. The cost of correcting such damage shall be a Limited Assessment against the Building Lot and may be collected as provided herein for the collection of other Assessments.

ARTICLE VIII: ASSESSMENTS

- 8.1 <u>Covenant to Pay Assessments</u>. By acceptance of a deed to any Building Lot in Aspen Ridge, each Owner of such Building Lot thereby covenants and agrees to pay when due all Assessments or charges made by the Master Association and/or a Local Association, including all Regular, Special and Limited Assessments and charges made against such Owner pursuant to the provisions of this Master Declaration or other applicable instrument.
 - 8.1.1 <u>Assessment Constitutes Lien</u>. Such Assessments and charges together with interest, costs and reasonable attorneys' fees which may be incurred in collecting the same, shall be a charge on the land and shall be a continuing lien upon the property against which each such Assessment or charge is made.
 - 8.1.2 <u>Assessment is Personal Obligation</u>. Each such Assessment, together with interest, costs and reasonably attorneys' fees, shall also be the personal obligation of the Owner of such-property beginning with the time when the Assessment falls due. The personal obligation for delinquent Assessments shall not pass to such Owner's successors in title unless expressly assumed by them but shall remain such Owner's personal obligation regardless of whether he remains an Owner.
- 8.2 <u>Uniform Rate of Assessment</u>. All Assessments must be fixed at a uniform rate for each type of Building Lot, but the basis and rate of Assessments for each type of use may be varied as provided below:

Building Lots shall be assessed on the basis appropriate for each type of such use which types may be based upon classification including, without limitation, single-family dwellings, attached dwellings or clustered dwellings, and adjoining units as determined by the Board from time to time. The rate of Assessment levied against Building Lots within the various phases may be varied based upon the Board's sole and exclusive determination that any specific item in the applicable Association's budget may more directly benefit a certain phase of the Property in excess of its proportionate share, or that the applicable Association has provided services to such phase in excess of those to other phases within the Property, provided, however, that such rate of Assessment shall be uniform, and proportionate to the use within each phase.

- 8.3 <u>Regular Assessments</u>. All Owners are obligated to pay Regular Assessments to the treasurer of the Association on a schedule of payments established by the Board.
 - 8.3.1 <u>Purpose of Regular Assessments</u>. The proceeds from Regular Assessments are to be used to pay for all costs and expenses incurred by an Association, including legal and attorneys fees and other professional fees, for the conduct of its affairs, including without limitation the costs and expenses of construction, improvement, protection, maintenance, repair, management and operation of the Common Areas, including all Improvements located on such areas owned and/or managed and maintained by such Association (the "Operating Expenses"), and an amount allocated to an adequate reserve fund to be used for repairs, replacement, maintenance and improvement of those elements of the Common Area, or other property of an Association that must be replaced and maintained on a regular basis (the "Repair Expenses"). The Operating Expenses and the Repair Expenses are collectively referred to herein as the "Expenses.'
 - 8.3.2 <u>Computation of Regular Assessments</u>. An Association shall compute the amount of its Expenses on an annual basis. The Board shall compute the amount of Regular Assessments owed beginning the first day of the third month following the month in which the closing of the first sale

of a Building Lot occurs in the Property for the purposes of the Master Association's Regular Assessment, and beginning on such date as is set forth in the Supplemental Declaration for a Local Association's Regular Assessment ("Initiation Dat?). Thereafter, the computation of Regular Assessments shall take place not less than thirty (30) nor more than sixty (60) days before the beginning of each fiscal year of an Association. The computation of the Regular Assessment for the period from the Initiation Date until the beginning of the next fiscal year shall be reduced by an amount which fairly reflects the fact that such period was less than one year.

- 8.3.3 <u>Amounts Paid by Owners</u>. The Board can require, in its discretion or as provided in the Project Documents, payment of Regular Assessments in monthly, quarterly, semi-annual or annual installments. The Regular Assessment to be paid by any particular Owner for any given fiscal year shall be computed as follows:
 - 8.3.3.1 As to the Master Association's Regular Assessment, each Owner, except for the Grantor, as provided further in subparagraph 8.3.3.3 below, shall be assessed and shall pay an amount computed by multiplying the Association's total advance estimate of Expenses by the fraction produced by dividing the Building Lots attributable to the Owner by the total number of Building Lots in the Property;
 - 8.3.3.2 As to any Local Association, each Owner who is also a Member of such Association, except for the Grantor, as provided further in subparagraph 8.3.3.3 below, shall be assessed and shall pay an amount computed by multiplying such Association's total advance estimate of Expenses by the fraction produced by dividing the number of Building Lots in the applicable Phase attributable to such Owner by the total number of Building Lots in such Phase; and
 - 8.3.3.3 For two (2) years following the date assessments for a Phase are assessed against the Owners of Building Lots in such Phase, Grantor shall not be assessed Regular Assessments for each Building Lot in such Phase of which Grantor is an Owner. However, during such two (2) year period, Grantor shall pay an amount equal to the Operating Expenses shortfall of the applicable Association for each Phase (the "Shortfall Payment"), which Shortfall Payment shall be an amount less than or equal to the Regular Assessments multiplied by the total number of Building Lots in such Phase owned by Grantor on the date Regular Assessments are assessed against the Owners of Building Lots in such Phase. Grantor's Shortfall Payment in connection with such Phase shall end two (2) years after the date assessments in such Phase begin. Thereafter, Grantor shall be assessed Regular Assessments for each Building Lot in such Phase of which Grantor is an Owner.

8.4 Special Assessments.

8.4.1 <u>Purpose and Procedure</u>. In the event that the Board of an Association shall determine that its respective Regular Assessment for a given calendar year is or will be inadequate to meet the Expenses of such Association for any reason, including, without limitation, costs of construction, reconstruction, unexpected repairs or replacement of Improvements upon the Common Area, attorney's fees and/or litigation costs, other professional fees, or for any other reason, the Board thereof shall determine the approximate amount necessary to defray such Expenses and levy a Special Assessment against the portions of the Property within its jurisdiction which shall be computed in the same manner as Regular Assessments. The Board shall, in its discretion, determine the schedule under which such Special Assessment will be paid.

- 8.4.2 <u>Consistent Basis of Assessment</u>. Every Special Assessment levied by and for an Association shall be levied and paid upon the same basis as that prescribed for the levying and payment of Regular Assessments for such Association.
- 8.5 <u>Limited Assessments</u>. Notwithstanding the above provisions with respect to Regular and Special Assessments, a Board ma~ levy a Limited Assessment against a Member as a remedy to reimburse the Association for costs incurred in bringing the Member and/or such Member's Building Lot into compliance with the provisions of the governing instruments for Aspen Ridge.
- 8.6 <u>Assessment Period</u>. Unless otherwise provided in the Project Documents, the Assessment period shall commence on June 1 of each year and terminate May 31 of the year in which the Initiation Date occurs. The first Assessment shall be pro-rated according to the number of months remaining in the fiscal year and shall be payable in equal monthly installments.
- 8.7 Notice and Assessment Due Date. Ten (10) days prior written notice of Regular and Special Assessments shall be sent to the Owner of every Building Lot subject thereto, and to any person in possession of such Building Lot. The due dates for installment payment of Regular Assessments and Special Assessments shall be the first day of each month unless some other due date is established by the Board. Each monthly installment of the Regular Assessment or Special Assessment shall become delinquent if not paid within ten (10) days after the levy thereof. There may accrue, at the Board's uniform discretion, with each delinquent installment payment a late charge equal to ten percent (10%) of the delinquent installment. In addition, -each installment payment which is delinquent for more than twenty (20) days may accrue, at the Board's uniform discretion, interest at eighteen percent (18%) per annum calculated the date of delinquency to and including the date full payment is received by an Association. An Association may bring an action against the delinquent Owner and may foreclose the lien against such Owner's Building Lot as more fully provided herein. Each Owner is personally liable for Assessments, together with all interest, costs and attorney's fees, and no Owner may exempt such Owner from such liability by a waiver of the use and enjoyment of the Common Areas, or by lease or abandonment of such Owner's Building Lot.
- 8.8 Estoppel Certificate. The Association, upon at least twenty (20) days prior written request, shall execute, acknowledge and deliver to the party making such request, a statement in writing stating whether or not, to the knowledge of the Association, a particular Owner is in default under the provisions of this Master Declaration, and further stating the dates to which any Assessments have been paid by the Owner. Any such certificate delivered pursuant to this Article may be relied upon by any prospective purchaser or mortgagee of the Owner's Building Lot. Reliance on such Certificate may not extend to any default as to which the signor shall have had no actual knowledge.
- 8.9 Special Notice and Quorum Requirements. Notwithstanding anything to the contrary contained in the Project Documents, written notice of any meeting called for the purpose of levying a Special Assessment, or for the purpose of obtaining a membership vote in connection with an increase in the Regular Assessment, shall be sent to all Members of an Association and to any person in possession of a Building Lot in the applicable Phase, not less than fifteen (15) days nor more than thirty (30) days before such meeting. At the first such meeting called, the presence of Members or of proxies entitled to cast sixty percent (60%) of the total votes of the Association shall constitute a quorum. If such quorum is not present, subsequent meetings may be called subject to the same notice requirement, and the required quorum at the subsequent meetings shall be fifty percent (50%) of the quorum required at the preceding meeting. No such subsequent meeting shall be held more than thirty (30) days following the preceding meeting.

ARTICLE IX: ENFORCEMENT OF ASSESSMENTS; LIENS

9.1 Right to Enforce. The Master Association has the right to collect and enforce its Assessments pursuant to the provisions hereof. Each Owner of a Building Lot, upon becoming an Owner of such Building Lot shall be deemed to covenant and agree to pay each and every Assessment provided for in this Master Declaration and agrees to the enforcement of all Assessments in the manner herein specified. In the event an attorney or attorneys are employed for the collection of any Assessment, whether by suit or otherwise, or to enforce compliance with or specific performance of the terms and conditions of this Master Declaration, each Owner agrees to pay reasonable attorney's fees in addition to any other relief or remedy obtained against such Owner. The Board or its authorized representative may enforce the obligations of the Owners to pay such Assessments by commencement and maintenance of a suit at law or in equity, or the Board may exercise the power of foreclosure and sale pursuant to this Article to enforce the liens created hereby. A suit to recover a money judgment for an unpaid Assessment shall be maintainable without foreclosing or waiving the lien hereinafter provided.

9.2 Assessment Liens.

- 9.2.1 <u>Creation</u>. There is hereby created a claim of lien with power of sale on each and every Building Lot to secure payment of any and all Assessments levied against such Building Lot pursuant to this Master Declaration together with interest thereon at the maximum rate permitted by law arid all costs of collection which may be paid or incurred by the Association making the Assessment in connection therewith, including reasonable attorneys' fees. All sums assessed in accordance with the provisions of this Master Declaration shall constitute a lien on such respective Building Lots upon recordation of a claim of lien with the Valley County Recorder. Such lien shall be prior and superior to all other liens or claims created subsequent to the recordation of the notice of delinquency and claim of lien except for tax liens for real property taxes on any Building Lot and Assessments on any Building Lot in favor of any municipal or other governmental assessing body which, by law, would be superior thereto.
- 9.2.2 <u>Claim of Lien</u>. Upon default of any Owner in the payment of any Regular, Special or Limited Assessment issued hereunder, the Association may Cause to be recorded in the office of the Valley County Recorder a claim of lien. The claim of lien shall state the amount of such delinquent sums and other authorized charges (including the cost of recording such notice), a sufficient description of the Building Lot(s) against which the same have been assessed, and the name of the record Owner thereof. Each delinquency shall constitute a separate basis for a notice and claim of lien, but any number of defaults may be included within a single notice and claim of lien. Upon payment to the Association of such delinquent sums and charges in connection therewith or other satisfaction thereof, the Association shall cause to be recorded a further notice stating the satisfaction of relief of such delinquent sums and charges. The Association may demand and receive the cost of preparing and recording such release before recording the same.
- 9.3 Method of Foreclosure. Such lien may be foreclosed by appropriate action in court or by sale by the Association establishing the Assessment, its attorney or other person authorized to make the sale. Such sale shall be conducted in accordance with the provisions of the Idaho Code applicable to the exercise of powers of sale permitted by law. The Board is hereby authorized to appoint its attorney, any officer or director of the Association, or any title company authorized to do business in Idaho as trustee for the purpose of conducting such power of sale or foreclosure.
- 9.4 <u>Required Notice</u>. Notwithstanding anything contained in this Master Declaration to the contrary, no action may be brought to foreclose the lien created by recordation of the notice of delinquency

and claim of lien, whether judicially, by power of sale or otherwise, until the expiration of thirty (30) days after a copy of such claim of lien has been deposited in the United States mail, certified or registered, postage prepaid, to the Owner of the Building Lot(s) described in such notice of delinquency and claim of lien, and to the person in possession of such Building Lot(s) and a copy thereof is recorded by the Association in the Office of the Valley County Recorder.

- 9.5 <u>Subordination to Certain Trust Deeds</u>. The lien for the Assessments provided for herein in connection with a given Building Lot shall not be subordinate to the lien of any deed of trust or mortgage except the lien of a first deed of trust or first mortgage given and made in good faith and for value that is of record as an encumbrance against such Building Lot prior to the recordation of a claim of lien for the Assessments. Except as expressly provided in this Article with respect to a first mortgagee who acquires title to a Building Lot, the sale or transfer of any Building Lot shall not affect the Assessment lien provided for herein, nor the creation thereof by the recordation of a claim of lien, on account of the Assessments becoming due whether before, on, or after the date of such sale or transfer, nor shall such sale or transfer diminish or defeat the personal obligation of any Owner for delinquent Assessments as provided for in this Master Declaration.
- 9.6 <u>Rights of Mortgagees</u>. Notwithstanding any other provision of this Master Declaration, no amendment of this Master Declaration shall operate to defeat the rights of the beneficiary under any deed of trust or a mortgage under any mortgage upon a Building Lot made in good faith and for value, and recorded prior to the recordation of such amendment, provided that after the foreclosure of any such deed of trust such Building Lot shall remain subject to this Master Declaration as amended.

ARTICLE X: INSPECTION OF ASSOCIATION'S BOOKS AND RECORDS

- 10.1 <u>Member's Right of Inspection</u>. The membership register, books of account and minutes of meetings of the Board and committees of an Association shall be made available for inspection and copying by any Member of an Association or by such Member's duly appointed representatives, at any reasonable time and for a purpose reasonably related to such Member's interest as a Member at the office of the Association or at such other place as the Board of such Association shall prescribe. No Member or any other person shall copy the membership register for the purposes of solicitation of or direct mailing to any Member of an Association.
- 10.2 <u>Rules Regarding Inspection of Books and Records</u>. The Board shall establish reasonable rules with respect to: notice to be given to the custodians of the records by the persons desiring to make the inspection; hours and days of the week when such an inspection may be made; and payment of the cost of reproducing copies of documents requested pursuant to this Article.
- 10.3 <u>Director's Rights of Inspection</u>. Every director of the Board shall have the absolute right at any reasonable time to inspect all books, records and documents of the Association, and the physical properties owned or controlled by the Association. The right of inspection by a director includes the right to make extracts and copies of documents.

ARTICLE XI: ARCHITECTURAL COMMITTEE

- design guidelines (the Design Guidelines"). No Improvements on any portion of the Property shall be constructed, placed or removed, except those of Grantor, without Architectural Committee approval as provided by the Design Guidelines. The Design Guidelines are designed to protect the special qualities of Aspen Ridge, and to encourage creative design, by providing general architectural, design and construction guidelines (including Building Envelope guidelines), landscape guidelines (including a description of existing, natural conditions, and vegetation), submittal and review procedures, and fees and charges for review. This Master Declaration is intended to serve as authority for the Architectural Committee to use its judgment to see that all Improvements conform and harmonize as to external design, quality and type of construction, architectural character, materials, color, location on the Building Envelope, height, grade and finish ground elevation, natural conditions, landscaping and all aesthetic considerations as set forth in this Master Declaration, and Supplemental Declaration, and in the Design Guidelines. The content of the Design Guidelines may be modified and amended from time to time as provided in the Design Guidelines.
- Creation; Grantor's Right of Appointment. Within thirty (30) days of the date on which 11.2 Grantor first conveys a Building Lot to an Owner, Grantor shall appoint three (3) individuals to serve on the Aspen Ridge architectural committee (the "Architectural Committee"). Thereafter, at any time, and from time to time, until such time as the Class B Membership is terminated, Grantor shall have the exclusive right, in Grantor's sole discretion, to appoint, remove and replace all members of the Architectural Committee. At all other times, the Board of the Master Association shall have the right to appoint, remove and replace all members of the Architectural Committee. A Local Association shall not establish an architectural committee. If a vacancy on the Architectural Committee occurs and a permanent replacement has not yet been appointed, Grantor or the Board, as the case may be, may appoint an acting member to serve for a specified temporary period not to exceed one (1) year. A member of the Architectural Committee need not be an Owner. Members of the Architectural Committee may be removed by the person appointing them at any time without cause. The Architectural Committee shall review, study, and either approve or reject the proposed Improvements on the Property, all in compliance with the Master Declaration, any Supplemental Declaration, and the Design Guidelines. The actions of the Architectural Committee in the exercise of its discretion by its approval or disapproval of the proposed Improvements on the Property, or with respect to any other matter before it, shall be conclusive and binding on all interested parties.
- Association. The Architectural Committee shall have the right to charge a fee for each application submitted to it for review in an amount which may be established by the Architectural Committee from time to time and such fees shall be collected by the Architectural Committee and remitted to the applicable Association to help defray the expenses of the Architectural Committee's operation, including reasonable payment to each member of the Architectural Committee for their services as provided herein.
- Non-Liability of Architectural Committee Members. Approval by the Architectural Committee does not necessarily assure approval of the Improvements by any appropriate governmental or quasi-governmental agency, board or commission. Notwithstanding that the Architectural Committee has approved Improvements, plans and specifications, neither the Architectural Committee nor any of its members shall be responsible or liable to any Association or to any person, Owner, or Grantor with respect to any loss, liability, claim or expenses which may arise by reason of such approval of the Improvements, unless due to the willful misconduct or bad faith of the Architectural Committee. Neither the Board, Architectural Committee or any agent thereof nor Grantor or any of its partners, employees, agents or consultants shall be responsible in any way for any defects in any plans or specifications submitted, revised or approved in accordance with the provisions of the Project Documents, nor for any structural or other defects in any work

done according to such plans and specifications. In any and all events, the Architectural Committee shall be defended and indemnified and held harmless by the Master Association in any such suit or proceeding which may arise by reason of the Architectural Committee's decision, The Master Association, however, shall not be obligated to defend, indemnify and hold harmless each member of the Architectural Committee to the extent any such member of the Architectural Committee shall be adjudged to be liable for negligence or misconduct in the performance of such member's duty as a member of the Architectural Committee, unless and then only to the extent that the court in which such action or suit may be brought shall determine that despite the adjudication of liability, but in view of all circumstances of the case, such member is fairly and reasonably entitled to indemnification and defense for such expense if such court shall deem proper.

ARTICLE XII: EASEMENTS

- 12.1 Owners: Easements of Enjoyment. Every Owner shall have a nonexclusive easement for the use and enjoyment of the Common Area which shall be appurtenant to and shall pass with the title to every Building Lot, subject to the easements set forth in this Master Declaration, as supplemented and amended from time to time.
- 12.2 <u>Delegation of Use</u>. Any Owner may delegate, in accordance with the Project Documents, such Owner's right of enjoyment in the Common Area, to such Owner's tenants, employees, family, guests or invitees.
- 12.3 <u>Recorded Easements</u>. The Property, and all portions thereof, shall be subject to all easements shown on any recorded Plat affecting the Property, or any portion thereof, and to any other easements of record or of use as of the date of recordation of the Master Declaration, as supplemented and amended from time to time.
- Easements of Encroachment. There shall be reciprocal appurtenant easements of encroachment as between each Building Lot and such portion or portions of the Common Area adjacent thereto, or as between adjacent Building Lots, due to the unwilful placement or settling or shifting of the Improvements including, without limitation, structures, walkways, bike paths, sidewalks and driveways constructed, reconstructed or altered thereon in accordance with the terms of this Master Declaration. Easements of encroachment shall be valid only so long as they exist, and the rights and obligations of Owners shall not be altered in any way because of encroachments, settling or shifting of the Improvements; provided, however, that in no event shall a valid easement for encroachment occur due to the willful act or acts of an Owner. In the event a structure on any Building Lot is partially or totally destroyed, and then repaired or rebuilt, the Owners of each Building Lot agree that minor encroachments within and over adjoining Building Lots that existed prior to the encroachment may be reconstructed pursuant to the easement granted by this paragraph.
- Party Walls. Building Lots may include party walls, being the common walls between two Building Lots. To the extent any party wall exists, there is hereby created a common reciprocal easement for the location of such party wall. Each Owner shall have the right to use the surface of any party wall contained within the interior of the Owner's Building Lot, provided that an Owner shall not drive, place or cause to be driven or placed any nail, bolt, screw or other object into a party wall which penetrates the surface of such party wall more than one inch. The Owner shall respectively own to the centerline of any party wall. The cost of reasonable repair and maintenance of a party wail shall be shared equally by the Owners of such party wall. Such party wail shall be maintained in good condition by the Owners thereof, free of structural defects and using reasonable care to avoid injury to the adjoining property. Notwithstanding any other provisions in this paragraph, an Owner who by negligent or wilful act or acts causes a party wall to be damaged and/or exposed to the elements shall bear the whole cost of furnishing the necessary protection against such elements and/or repair to such party wall. If such party wall is destroyed or damaged by fire or other casualty, either Owner may restore such party wall and if the other Owner thereafter makes use of such party wall, such Owner shall contribute one-half (1/2) of the cost of such restoration. This right of contribution shall be without prejudice to any right to call for a larger contribution under any rule of law regarding liability for negligent or wilful acts or omissions.
- 12.6 <u>Easements of Access</u>. Grantor expressly reserves for the benefit of all the Property reciprocal easements of access, ingress and egress for all Owners to and from their respective Building Lots for installation and repair of utility services, for drainage of water over, across and upon adjacent Building Lots and Common Areas resulting from the normal use of adjoining Building Lots or Common Areas, and for

necessary maintenance and repair of any Improvement including, without limitation, fencing, retaining walls, lighting facilities, mailboxes and sidewalk abutments, trees and landscaping. Such easements may be used by Grantor, and by all Owners, their guests, tenants and invitees, residing on or temporarily visiting the Property, for pedestrian walkways, vehicular access and such other purposes reasonably necessary for the use and enjoyment of a Building Lot or Common Area.

- 12.7 <u>Drainage and Utility Easements</u>. Notwithstanding anything expressly or impliedly contained herein to the contrary, this Master Declaration shall be subject to all easements heretofore or hereafter granted by Grantor for the installation and maintenance of utilities and drainage facilities that are required for the development of the Property. In addition, Grantor hereby reserves for the benefit of any Association the right to grant additional easements and rights-of-way over the Property and/or a Phase, as appropriate, to utility companies and public agencies as necessary or expedient for the proper development of the Property until close of escrow for the sale of the last Building Lot in the Property.
 - 12.7.1 Improvement of Drainage and Utility Easement Areas. The Owners of Building Lots are hereby restricted and enjoined from constructing or altering any Improvements upon any drainage or utility easement areas as shown on the Plat or otherwise designated in any recorded document which would interfere with or prevent the easement from being used for such purpose; provided, however that the Owner of such Building Lots, and Grantor, Master Association or designated entity with regard to the landscaping easement described in this Article, shall be entitled to install and maintain landscaping on such easement areas, subject to approval by the Architectural Committee, so long as the same would not interfere with or prevent the easement areas from being used for their intended purposes; provided further, that any damage sustained to Improvements on the easement areas as a result of legitimate use of the easement area shall be the sole and exclusive obligation of the Owner of the Building Lot whose Improvements were so damaged.
- 12.8 <u>Rights and Duties Concerning Utility Easements</u>, The rights and duties of the Owners of the Building Lots within the Property with respect to utilities shall be governed by the following:
 - 12.8.1 Wherever utility house connections are installed within the Property, which connections or any portions thereof lie in or upon Building Lots owned by an Owner other than the Owner of the Building Lot served by the connections, the Owner of the Building Lot served by the connections shall have the right, and is hereby granted an easement to the full extent necessary therefor, to enter upon any Building Lot or to have their agent enter upon any Building Lot within the Property in or upon which said connections or any portion thereof lie, to repair, replace and generally maintain the connections as and when it may be necessary; and
 - 12.8.2 Whenever utility house connections are installed within the Property, which connections serve more than one Building Lot the Owner of each Building Lot served by the connections shall be entitled to full use and enjoyment of such portions of said connections as service such Owner's Building Lot.
- 12.9 <u>Driveway Easements</u>. Whenever a driveway is installed within the Property which in whole or in part lies upon a Building Lot owned by an Owner other than the Owner of the Building Lot served, or installed to serve more than one Building Lot, the Owner of each Building Lot served or to be served by such driveway shall be entitled to full use and enjoyment of such other Building Lot as required to service such Owner's Building Lot or to repair, replace or maintain such driveway.
 - 12.10 <u>Disputes as to Sharing of Costs</u>. In the event of a dispute between Owners with respect to the

repair or rebuilding of utility connections or driveways, or with respect to the sharing of the cost therefor, upon written request of one of such Owners addressed to the applicable Association, the mailer shall be submitted to the Board which shall decide the dispute and, if appropriate, make an appropriate Assessment against any or all of the Owners involved on behalf of the prevailing Owner(s), which Assessment shall be collected and enforced in the manner provided by this Master Declaration for Limited Assessments.

- 12.11 General Landscape Easement. An easement is hereby reserved to each appropriate Association, its contractors, employees, and agents, to enter those portions of Building Lots, for the purpose of installing, maintaining, replacing and-restoring exterior landscaping, and natural vegetation and habitat. Such landscaping activity shall include, by way of illustration and not of limitation, the mowing of lawns, irrigation, sprinkling, tree and shrub trimming and pruning, walkway improvement, seasonal planting and such other landscaping activities within the Property as such Association shall determine to be necessary from time to time.
- 12.12 <u>Grantor's Rights Incident to Construction</u>. Grantor, for itself and its successors and assigns, hereby retains a right and easement of ingress and egress over, in, upon, under, and across the Common Area and the right to store materials thereon and to make such other use thereof as may be reasonably necessary or incident to the construction of the Improvements on the Property owned by Grantor; provided, however, that no such rights shall be exercised by Grantor in such a way as to unreasonably interfere with the occupancy, use, enjoyment, or access to an Owner's Building Lot by that Owner or such Owner's family, tenants, employees, guests, or invitees.
- 12.13 <u>Easements Deemed Created</u>. All conveyances of Building Lots made after the date of the recording of the Master Declaration, as amended and supplemented from time to time whether by Grantor or otherwise, shall be construed to grant and reserve the easements contained in this Article, even though no specific reference to suck easements or to this Article appears in the instrument for such conveyance.
- the City of McCall an easement for all Waterways and related pipes, pumps and other equipment over, across and under all Building Lots and Common Areas, to the extent reasonably required to maintain any Waterway system installed by Grantor on the Property or pursuant to plans and specifications approved by the Architectural Committee. The Master Association shall have the right, but not the obligation, to maintain all Waterways to be maintained by the City of McCall, and to bill the City of McCall for all such maintenance conducted by the Master Association. Any relocation of the water lines installed as a part of such system shall not be undertaken in any way which interrupts the flow of water through the system or damages the system in any other fashion. Grantor reserves the right to make any reconfiguration of any Waterway which it determines, in its own discretion, to be necessary, expedient or desirable; provided, however, that nothing herein shall reserve unto Grantor the right to take any action which would disturb, encroach upon or endanger the foundation of any building, nor shall Grantor take any action which would materially alter any Waterway's proximity to improved property abutting such Waterway. Under no circumstances whatsoever shall the Waterways be used by any Owner, Member, tenants, invitees, and/or guests for recreational purposes including, without limitation, wading and/or swimming.
- 12.15 <u>Reservation for Expansion</u>, Grantor hereby reserves to itself and for Owners of Building Lots and Phases in all future phases of the Property a perpetual easement and right-of-way for access over, upon, and across the Property for construction, utilities, drainage, ingress and egress, and for use of the Common Area. The location of these easements and rights-of-way must be approved and may be documented by Grantor by recorded instruments.
 - 12.16 Emergency Easement. A general easement is hereby granted to all police, sheriff, fire

protection, ambulance, and all other similar emergency agencies or persons to enter upon all streets and upon the Property in the proper performance of their duties.

- Association, and any member of the Board or manager, if any, and their respective officers, agents, employees, and assigns, upon, across, over, in, and under the Building Lots and Phases and a right to make such use of the Building Lots and Phases as may be necessary or appropriate to make emergency repairs or to perform the duties and functions which an Association is obligated or permitted to perform pursuant to the Project Documents, including the right to enter upon any Building Lot or Phase for the purpose of performing maintenance to the landscaping or the exterior of Improvements to such Building Lot or Phase as required by the Project Documents.
- 12.18 <u>Association's Responsibility</u>. An Association shall maintain and keep the Common Area in good repair, such maintenance to be funded as provided herein. This maintenance shall include, without limitation, maintenance, repair, and replacement, subject to any insurance then in effect, of all landscaping and other flora, structures, and Improvements situated within the Common Area.

ARTICLE XIII: DAMAGE OR DESTRUCTION

- 13.1 Master Association as Attorney in Fact. Each and every Owner hereby irrevocably constitutes and appoints the Master Association as such Owner's true and lawful attorney-in-fact in such Owner's name, place, and stead for the purpose of dealing with the Improvements on the Common Area upon damage or destruction as provided in this Article or a complete or partial taking as provided in the next Article below. Acceptance by any grantee of a deed or other instrument of conveyance from Grantor or from any Owner shall constitute appointment of the attorney-in-fact as herein provided. As attorney-in-fact, the Master Association shall have full and complete authorization, right, and power to make, execute, and deliver any contract, assignment, deed, waiver, or other instrument with respect to the interest of any Owner which may be necessary or appropriate to exercise the powers granted herein to the Master Association as attorney-in-fact.
- 13.2 Estimate of Damages or Destruction. As soon as practical after an event causing damage to or destruction to any part of the Common Area, the Master Association shall, unless such damage or destruction shall be minor, obtain an estimate or estimates that it deems reliable and complete of the costs of repair and reconstruction of that part of the Common Area so damaged or destroyed. "Repair and reconstruction" as used in this Article shall mean restoring the damaged or destroyed Improvements to substantially the same condition in which they existed prior to the damage or destruction.
- 13.3 <u>Repair and Reconstruction</u>. As soon as practical after obtaining estimates, the Master Association shall diligently pursue to completion the repair and reconstruction of the damaged or destroyed Improvements. As attorney-in-fact for the Owners, the Master Association may take any and all necessary or appropriate action to effect repair and reconstruction, and no consent or other action by any Owner shall be necessary. Assessments of the Master Association shall not be abated during any period of insurance adjustments and repair and reconstruction.
- 13.4 <u>Funds for Repair and Reconstruction</u>. The proceeds received by the Master Association from any hazard insurance shall be used for the purpose of repair and reconstruction, If the proceeds of the insurance are insufficient to pay the estimated or actual cost of such repair and reconstruction, the Master Association may assess and collect in advance from all Owners a Special Assessment sufficient to provide funds to pay such estimated or actual costs of repair and reconstruction. Further assessments may be made in like manner if the amounts collected prove insufficient to complete such repair and reconstruction.
- 13.5 <u>Disbursement of Funds for Repair and Reconstruction</u>. The insurance proceeds held by the Master Association and the amounts received from the Special Assessments constitute a fund for the payment of the costs of repair and reconstruction after casualty. It shall be deemed that the first money disbursed in payment for the costs of repair and reconstruction shall be made from insurance proceeds, and the balance from the Special Assessments. If there is a balance remaining after payment of all costs of such repair and reconstruction, such balance shall be distributed to the Owners in proportion to the contributions each Owner made as a Special Assessment to the Master Association under this Article or, if no Special Assessments were made, then in equal shares per Building Lot, first to the mortgagees of a First Mortgage and then to the Owners, as their interests appear.
- 13.6 Decision Not to Rebuild. If Owners representing at least sixty seven percent (67%) of the total allocated votes in the Master Association and sixty seven percent (67%) of the mortgagees of a First Mortgage (based upon one vote for each mortgage owned) of the Building Lots agree in writing not to repair and reconstruct and no alternative improvements are authorized, then and in that event the damaged Common Area shall be restored to its natural state and maintained as an undeveloped portion of the Common Area by the Master Association in a neat and attractive condition, and any remaining insurance proceeds shall be distributed in equal shares per Building Lot, first to the mortgagees of a First Mortgage and then to the

Owners, as their interests appear.

13.7 <u>Damage or Destruction Affecting Building Lots</u>. In the event of damage or destruction to the Improvements located on any of the Building Lots, the Owner thereof shall promptly repair and restore the damaged Improvements to their condition prior to such damage or destruction, If such repair or restoration is not commenced within one hundred eighty (180) days from the date of such damage or destruction, or if repair and reconstruction is commenced but then abandoned for a period of more than ninety (90) days, then the Master Association may impose a fine of not less than fifty dollars (\$50) per day on the Owner of the Building Lot until repair and reconstruction is commenced, unless the Owner can prove to the reasonable satisfaction of the Master Association that such failure is due to circumstances beyond the Owner's control.

ARTICLE XIV: CONDEMNATION

- 14.1 <u>Rights of Owners</u>. Whenever all or any part of the Common Area shall be taken or conveyed in lieu of and under threat of condemnation by the Board acting as attorney-in-fact for all owners under instructions from any authority having the power of condemnation or eminent domain, each Owner shall be entitled to notice of the taking, but the Master Association shall act as attorney-in-fact for all Owners in the proceedings incident to the condemnation proceeding, unless otherwise prohibited by law.
- Condemnation; Distribution of Award; Reconstruction. The award made for such partial or complete taking shall be payable to the Master Association as trustee for all Owners to be disbursed as follows: If the taking involves a portion of the Common Area on which Improvements have been constructed, then, unless within sixty (60) days after such taking Grantor and Owners representing at least sixty seven percent (67%) of the Class A Members shall otherwise agree, the Master Association shall restore or replace such Improvements so taken on the remaining land included in the Common Area to the extent lands are available therefor, in accordance with plans approved by the Board and the Architectural Committee. If such Improvements are to be repaired or restored, the provisions in the Article immediately above regarding the disbursement of funds in respect to casualty damage or destruction which is to be repaired shall apply. If the taking does not involve any Improvements on the Common Area, or if there is a decision made not to repair or restore, or if there are net funds remaining after any such restoration or replacement is completed, then such award or net funds shall be distributed in equal shares per Building Lot, first to the mortgagees of any First Mortgage and then to the Owners, as their interests appear.

ARTICLE XV: RESOLUTION OF DISPUTES

If any dispute or question arises between Members or between Members and an Association or the Architectural Committee relating to the interpretation, performance or nonperformance, violation, or enforcement of the Project Documents, such dispute or violation may be subject to a hearing and determination by the Board.

ARTICLE XVI: MISCELLANEOUS

16.1 <u>Term.</u> The easements created hereunder shall be perpetual, subject only to extinguishment by the holders of such easements as provided by law. The covenants, conditions, restrictions and equitable servitude of this Master Declaration shall run until December 31, 2022, unless amended as herein provided. After December 31, 2022, such covenants, conditions and restrictions shall be automatically extended for successive periods of ten (10) years each, unless amended or extinguished by a written instrument executed by Members holding at least three-fourths (3/4) of the voting power of the Master Association and such written instrument is recorded with the Valley County Recorder.

16.2 Amendment.

- 16.2.1 <u>By Grantor</u>, Except as provided in paragraph 16.3 below, until the recordation of the first deed to a Building Lot in the Property, the provisions of this Master Declaration may be amended, modified, clarified, supplemented, added to (collectively, "amendment") or terminated by Grantor by recordation of a written instrument setting forth such amendment or termination. Any amendment affecting only a particular Phase may be made by Grantor by an amendment to this Master Declaration at any time up to the recordation of the first deed to a Building Lot in such Phase.
- 16.2.2 By Owners. Except where a greater percentage is required by express provision in this Master Declaration, the provisions of this Master Declaration, other than this Article, any amendment shall be by an instrument in writing signed and acknowledged by the president and secretary of the Master Association certifying and attesting that such amendment has been approved by the vote or written consent of Owners representing more than fifty percent (50%) of the votes in the Master Association, and such amendment shall be effective upon its recordation with the Valley County Recorder. Any amendment to this Article shall require the vote or written consent of Members holding ninety-five percent (95%) of the voting power of the Master Association.
- 16.2.3 Effect of Amendment, Any amendment of this Master Declaration approved in the manner specified above shall be binding on and effective as to all Owners and their respective properties notwithstanding that such Owners may not have voted for or consented to such amendment, Such amendments may add to and increase the covenants, conditions, restrictions and easements applicable to the Property but shall not prohibit or unreasonably interfere with the allowed uses of such Owner's property which existed prior to the said amendment.
- Mortgage Protection. Notwithstanding any other provision of this Master Declaration, no amendment of this Master Declaration shall operate to defeat or render invalid the rights of the beneficiary under any first deed of trust upon a Building Lot made in good faith and for value, and recorded prior to the recordation of such amendment, provided that after foreclosure of any such first deed of trust such Building Lot shall remain subject to this Master Declaration, as amended.
- 16.4 <u>Notices</u>. Any notices permitted or required to be delivered as provided herein shall be in writing and may be delivered either personally or by mail. If delivery is made by mail, it shall be deemed to have been delivered seventy-two (72) hours after the same has been deposited in the United States mail, first class, postage prepaid, addressed to any person at the address given by such person to the Master Association for the purpose of service of such notice, or to the residence of such person if no address has been given to the Master Association or to the address of such person as contained in the Valley County tax assessor's rolls. Such address may be changed from time to time by notice in writing to the Master Association, as provided in this paragraph 16.4.

16.5 Enforcement and Non-Waiver.

- 16.5.1 <u>Right of Enforcement</u>. Except as otherwise provided herein, any Owner of any Building Lot shall have the right to enforce any or all of the provisions hereof against any property within the Property and against the Owners thereof.
- 16.5.2 <u>Violations and Nuisances</u>. The failure of any Owner of a Building Lot to comply with any provision hereof, or with any provision of the Project Documents, is hereby declared a nuisance and will give rise to a cause of action in Grantor, an Association or any Owner of Building Lot(s) within the Property for recovery of damages or for negative or affirmative injunctive relief or both, However, any other provision to the contrary notwithstanding, only Grantor, the Master Association, the Board, or a duly authorized agent of any of them, may enforce by self-help any of the provisions hereof, and then only if such self-help is preceded by reasonable notice to the Owner.
- 16.5.3 <u>Violation of Law</u>. Any violation of any state, municipal or local law, ordinance or regulation pertaining to the ownership, occupation or use of any property within the Property is hereby declared to be a violation of this Master Declaration and subject to any or all of the enforcement procedures set forth in this Master Declaration and any or all enforcement procedures in law and equity.
 - 16.5.4 <u>Remedies Cumulative</u>. Each remedy provided herein is cumulative and not exclusive.
- 16.5.5 <u>Non-Waiver</u>. The failure to enforce any of the provisions herein at any time shall not constitute a waiver of the right to enforce any such provision.
- 16.6 <u>Use of Trademark</u>, Each Owner by acceptance of a deed for such Owner's Building Lot, whether it shall be so expressed in any such deed or other conveyance, shall be deemed to acknowledge that "Aspen Ridge" is a servicemark and trademark of Aspen Ridge Homeowners' Association, Inc., or its licensees, and to covenant that such Owner shall not use the term "Aspen Ridge" without the prior written permission of Aspen Ridge Homeowners' Association, Inc., or its licensees.
- 16.7 <u>Interpretation</u>. The provisions of this Master Declaration shall be liberally construed to effectuate its purpose of creating a uniform plan for the development and operation of the Property. This Master Declaration shall be construed and governed under the laws of the State of Idaho.
 - 16.7.1 <u>Restrictions Construed Together</u>, All of the provisions hereof shall be liberally construed together to promote and effectuate the fundamental concepts of the development of the Property as set forth in the recitals of this Master Declaration.
 - 16.7.2 <u>Restrictions Severable</u>. Notwithstanding the provisions of the foregoing paragraph 16.7.1, each of the provisions of this Master Declaration shall be deemed independent and severable, and the invalidity or partial invalidity of any provision or portion thereof shall not affect the validity or enforce ability of any other provision herein,
 - 16.7.3 <u>Singular Includes Plural</u>. Unless the context requires a contrary construction, the singular shall include the plural and the plural the singular and the masculine, feminine or neuter shall each including the masculine, feminine and neuter.
 - 16.7.4 <u>Captions</u>. All captions and titles used in this Master Declaration are intended solely for convenience of reference and shall not affect that which is set forth in any of the provisions

hereof,

16.8 Successors and Assigns. All references herein to Grantor, Owners, an Association or person shall be construed to include all successors, assigns, partners and authorized agents of such Grantor, Owners, Association or person.

IN WITNESS WHEREOF, the parties hereto have set our hands and seals this 27th of January ,2004.

It's: Member

ASPEN RIDGE JOINT VENTURE

STATE OF IDAHO)
) ss
County of Ada)

On this 27th day of January, 2004 before me, the undersigned, a Notary Public in and for said State, personally appeared DANIEL C. FULKERSON, known or identified to me to be the Member of FWM, INC., an Idaho limited liability company that executed the instrument or the person who executed the instrument on behalf of said corporation, and acknowledged to me that such LLC executed the same.

IN WITNESS WHEREOF, I have hereunto set my hand and affixed my official seal the day and year in this

certificate first written above.

tary Public for Idaho

EXHIBIT A <u>LEGAL DESCRIPTION OF PROPERTY</u>

DESIGN GUIDELINES

ASPEN RIDGE

TABLE OF CONTENTS

	Section	<u>Page</u>
	Introduction	1
1.	Site Development & Design	3
	Introduction	4
	Location of Construction	5
	Site Coverage	6
	Grading	10
	Drainage	12
	Paving, Driveways, Paths & Other Surface	13
2.	Architectural Character	14
	Introduction	15
	Continuing Lower Wall to Ground	16
	Exterior Elevations	17
	Roof Slopes	18
	Roof Height	19
	Roof Shape	20
	Roof Appurtenances	21
	Roof Surfacing Materials	23
	Chimneys	24
	Upper Wall Materials	25
	Number of Walls Materials	26
	Window	27
	Lighting	28
3.	Landscape Design	29
	Introduction	30
	Planting and Revegetation	31
	Walls and Fences	32
	Landscape Structures	34
	Site Furnishings	35
Appendix "A" Design Review Application & Check List		36
	Review Procedure	37
	Design Review Fee Schedule	38
	Preliminary Design Check List	39
	Final Design Check List	40
App	endix "B" Common Flora	41
	Common Trees and Shrubs	42.

	Trees	42	
	Shrubs	43	
	Wildflowers and Forbs	44	
	Grasses	47	
Appendix "C" H	Helpful Hints	48	

The design guidelines for Aspen Ridge are based upon a simple premise; that the natural qualities of the site should dictate each home location, and that each structure should be a simple design statement compatible with the site and the overall character of McCall.

The natural beauty and quality of Aspen Ridge are intended to be kept intact, and through the use and implementation of the design guidelines, the overall character of the community will be maintained.

These guidelines are intended to be used in conjunction with a formal design review. They are not a recommendations for good design. They are meant to give each home builder a sense of what the Architectural Committee will be looking for in its review. The intent of the guidelines is to leave as much design freedom as possible for each home builder.

These guidelines and the review by the Architectural Committee do not supersede, nor replace the requirements for any permits or review by the City of McCall or other governmental or regulatory agency.

Aspen Ridge and its staff welcomes dialogue with the owner, architect, and contractor regarding the intent and constraints exhibited in these design guidelines.

The design guidelines are broken down into three key areas; Site Design & Development, Architectural Character, and Landscape Design. Sensitivity to these three key elements in the design and construction of your residence will enhance not only your home, but all of Aspen Ridge.

Appendix "C"- "Helpful Hints" is provided to help you and your designers with key areas of concern which should be considered in order to avoid specific site and construction

problems due to the winter climate in McCall, Idaho. These "Helpful Hints" are not necessarily part of the design review process, but are merely provided as useful information derived from years of mountain/cold climate design experience.

To expedite the review of your application, there are two specific review steps; first a preliminary review for site and preliminary design, and then a full review of the building and the site development. Careful attention to and submittal of the check list found in Appendix "A" will aid in the smooth processing of each application.

SITE DESIGN & DEVELOPMENT

Major Goals:

- Compatibility of building location with key site features
- Preservation of the existing character of the building site
- Visual and physical adaptation of the building to its site
- Respect existing structures, view corridors, and solar orientation

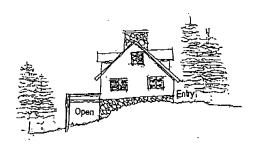
The design and development of each home and home site must take into account the key features which exist on and near the site. Aspen Ridge has visually surveyed the property and prepared a "map" for each home site. These "maps" identify the key features to be considered in the design and development of the site including:

major tree masses feature or "specimen" trees major rock outcroppings wetlands or other amenities general topography

Each home builder to verify and carefully integrate the existing site feature to preserve and maximize the natural benefits of each site.

Much of Aspen Ridge's terrain is wooded and sloped. This variation in site topography provides a variety of design opportunities which include:

Lower level entry/ garage access walk out upper level



Fall away lot" with walk out lower level

Location of Construction (Siting)

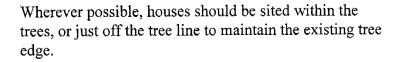
New building and other construction should be placed on the site with respect to the existing key feature such as

tree massing, topography, and rock outcroppings. Home sitting shall occur either within tree masses, or at the edge

of the tree line overlooking open space, or out in the open

where devoid of trees. The objective is to give each house

a sense of unity with its site and surroundings, providing scale to each house so as to not dominate the site.



Where neither of these alternatives is available, as in the meadow areas, houses should be sited in a massing sense, using landscaping as tools for relating to the existing site and adjacent sites.





The overall impact and quality of Aspen Ridge depends greatly on maintaining as much of the character and quality of the site and each home site as possible. In the design of each home, there are several key factors which will limit the size, coverage and location of the anticipated buildings.

In addition to the McCall zoning ordinances, the following minimum sideyards setbacks are required:

Home sites less than 80' wide 10' min. each side

The sum of both side yards setbacks

shall equal a min. of 30% of the lot width.

Home sites 80' to 125' wide 12' min. each side

The sum of both side yards setbacks

shall equal a min. of 30% of the lot width.

Home sites greater than 125' 15' min. each side

in width The sum of both side yard setback

shall equal a min. of 30% of the lot width.

Front yard setback si 20' minimum with a ten foot (10') variance allowed for side entry garages. Rear yard setback is 25' minimum and generally 35' minimum from any wetland areas adjacent to home site. Where wetlands encroach into home site, as defined on the AR constraints maps, minimum setback of 15' shall be maintained as a riparian zone.

Home site coverage maximums shall be based upon the following calculations:

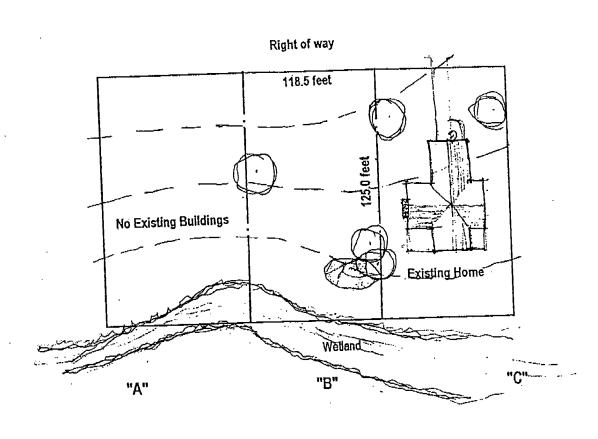
Building/house ("footprint") 100% Decks, patios, etc. 50%

Driveways, walks, etc. 35%

The maximum coverage for home sites is as follows:

Home sites less then 12,000 s.f. 25% 12,001 s.f. to 30,000 s.f. 20% Home sites over 30,000 s.f. 15%

A typical home site submittal should indicate the above as illustrated.



Lot "B" Block "X" Site Dimensions

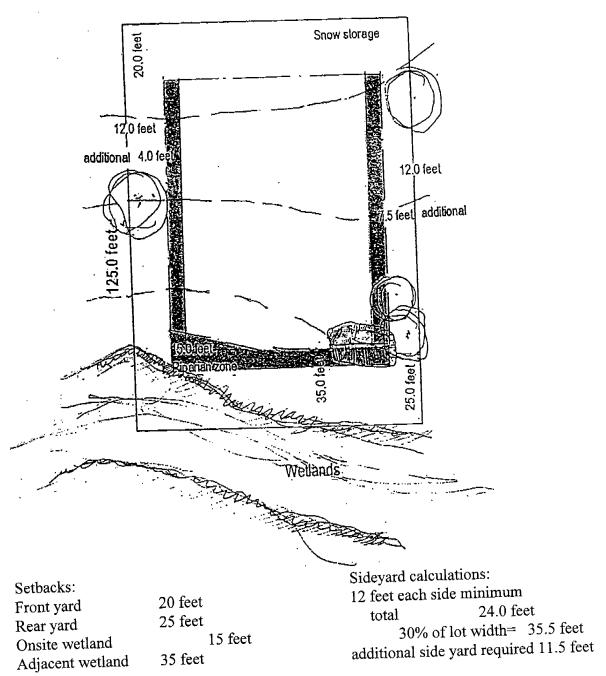
Site Size

118.5' x 125.0' 14,812.5 sq. ft.

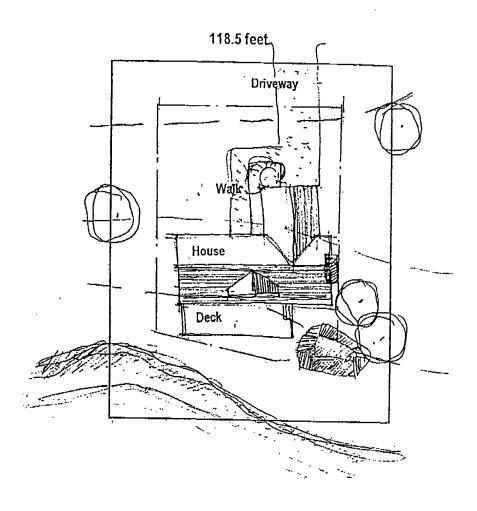
Typical Submittal for Home Site "B"



118.5 feet



Note: distribution of additional side yard requirements should be based upon careful review of each homesite and neighboring homesite or structures Typical Setback Submittal



Set Size: 14,812.5 sq. ft. Maximum coverage = 20% = 2,962.50 sq. ft.

"Footprint" of Main Floor 2,400 sp. Ft. Decks and Patio of 350 sq. ft. Driveways and walks of 810 sq. ft.


@ 100% 2,400.00 sq. ft. @ 50% 175.00 sq. ft. @ 35% __283.50 sq. ft.

Total (19.3%)

Typical Site Coverage Submittal

To preserve the existing land forms and site vegetation, grading plans for the construction of the house must be sensitive to the natural features of the site. The area of disturbance which is created through the construction and grading of the project needs to be carefully reviewed and considered in the layout of the home site. This is the area which will promote greater erosion and require more extensive revegetation.

Building and driveways must be carefully fitted into their sites. Every effort should be made to minimize grading and excavation, and to contain construction within fixed limits (this includes auto/truck parking, construction access, and material storage).



Measure must be taken to identify the area of disturbance in site, tag all trees over 6" in diameter within the area of disturbance and provide construction limits through the use of stakes and ribbon. All trees over 6" in diameter outside the area of disturbance shall also be marked.

All cut and fill requirements should confirm to good engineering practices providing naturally rounded tops and toes of slopes, confirming to the natural topography with temporary slope stabilization measures.

All trees designated for preservation on the site should be protected from injury during construction, and all grading within the tree's "drip line" should be avoided.

Drainage

Each building lot contains its own particular natural drainage pattern, the result of its topography and vegetation. Whenever possible, this surface drainage pattern should be preserved. Negative drainage impacts on neighboring sites must be minimized and fully mitigated.

Surface system (swales, culverts, retention basins) are preferable to closed underground systems. If closed underground systems are required, the release points must be designed to preclude erosion.

Due to the sensitivity of serval areas in Aspen Ridge, special attention must be paid erosion and silt control in and around wetlands.

All paved surface should have a scale and character that is suitable to Aspen Ridge. Paved surfaces should only be used where an unpaved surface is functionally unsuitable. Unpaved surfaces should be of natural materials, with all material and colors submitted to the Architectural Committee. Where paved surfaces are desired, the choice of material and the alignment of the path or driveway should be based upon both aesthetic and functional considerations,

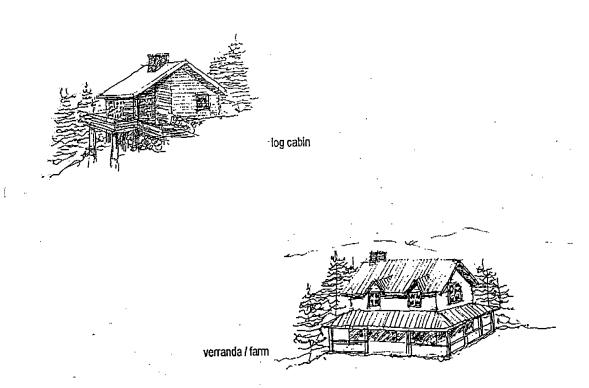
Acceptable paving materials include: asphalt, wood, on-site stone, decomposed granite or stone concrete, or brick paver

ARCHITECTURAL CHARACTER

Major Goals:

- Through the use of building masses, roofscapes, walls and site Relationship, emphasize the following:
 - O "genuine architecture" with human scale
 - o avoidance or allusions or "ersatz" or "caricaturistic" forms foreign to the McCall area.
 - o proximity to the ground; so the buildings "hug" the ground, rather than dominating the site.
 - o adaptation to the site in every possible way, including its severe winter climate, its terrain, its pattern of sunlight and shade, and its natural vegetation.

The design character of Aspen Ridgeis based upon "good" sense design. McCall had its own "vernacular architecture" including two major types of design approaches, the log cabin and the veranda/ranch home. Each of these styles had its own feeling and appropriateness to Aspen Ridge. A file of different houses and cabins is available for review at the office to assist in the design of a new home.




The "sense" or "impression" of a building should be that its walls continue down to the ground to give a feeling of solidarity and stability.

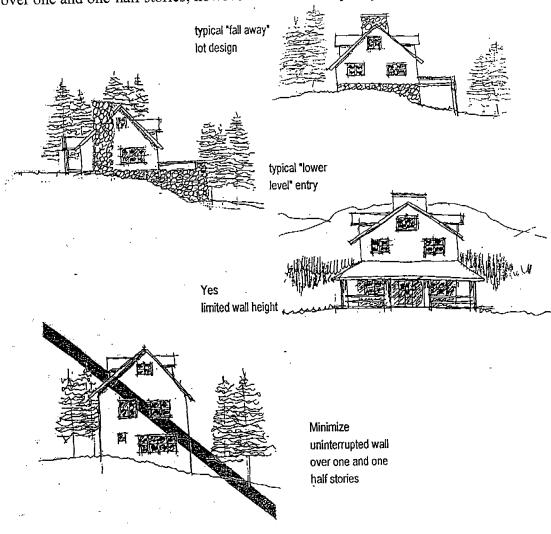


Yes Walls continue downward to rest on the ground. Any columns, piers, or other support members are sized as to give an appearance of mass and strength.

No Walls are held off the ground by thin members. The building is exposed to the elements, and seems to float in the air.



The exterior design of each home should take into consideration the various constraints of each site, especially the topography. Working with the slope and designing the entry to work within the existing terrain will help the house a part of the site. Exterior elevation generally should not have an uninterrupted wall over one and one-half stories; however in no case may they exceed two stories.

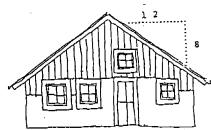


Roof Slopes

Roof Slopes are a major element of any house or outbuilding and one of the most important contributors to "sitting" a house down on a site, creating a "human scale". Both the roof slope and the overhang are the major determining factors of the "scale".

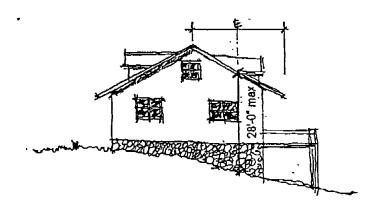
Roof slopes should typically be between 4 ½ in 12 to 8in 12 with overhangs generally 3'-0". The overhang will help protect windows and doors, providing a natural shedding area away from the face of the house, as well as assisting in creating this "scale".





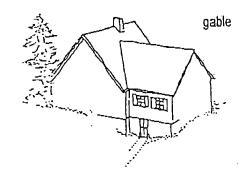
Roof with greater or lesser slope may be considered if they are part of an overall pleasing architectural design.


The maximum rood height shall not exceed twenty-eight feet (28'), measured at the midpoint of the roof line from natural garde unless extreme terrain conditions exist. Consistent with the McCall zoning, at no point shall the roof height measure over thirty-five feet (35') in height.



The following roof shapes are permitted:








The following roofs are permitted under certain conditions:


Shed roofs are allowed if attached to buildings
whose predominant shapes are one of the types
permitted without restriction. They may also be
allowed in minor outbuildings less than 150 sq. ft.
Shed roofs should not be the predominant shape.




Flat roofs are generally discouraged as the predominant roof form. They may be used in moderation as a secondary roof shape on buildings with an acceptable predominant roof form.

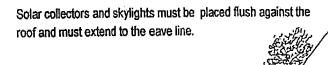



Roof appurtenances such as dormers, clerestories, and skylights create interesting and pleasant interior spaces. However, their location and design on the roof is critical to avoiding an overly confusing appearance.



Clerestories should be placed within the field of the roof ans should not extend to the eave line.







No

All exterior antennae, vents, shafts, etc. shall be confirmed within the roof or dormers and shall not protrude from the roof to form awkward-looking appurtenances. Any approved surface vents, shafts, etc. must be painted or coated to blend with the roof color.



Yes



No

Roof surfacing materials are an important means of blending the new construction into the existing character of the site. As careful selection of these materials may help to relate the buildings to their surroundings, the wrong color or texture may make the building garish or distracting. The roofing material choice should be based upon roof slope, roof assembly, and climate with the objective to blend the roof into its surroundings in a functionally appropriate fashion.

The following materials may be used:

slate

wood shingles

concrete tile

wood shake shingle

ceramic tile

asphalt composition (285# min.)

sod

metals


If a steel or aluminum metal roof is used, it must be color coated with a color approved by the Architectural Committee. Copper, zinc, terne, or Kor-ten steel may be used without any coating. All roofing flashing and appurtenances shall be of a painted or coated color harmonious with the roof and upper wall surfaceing,


No roof murals will be permitted.

Wood, stucco, concrete, and masonry finished flues are permitted.

Any metal flue must have a chimney shroud. A flat top is preferred, and a side vent for the flue (with a spark arrester) is recommended.

Unfinished, exposed metal or masonry block chimneys shall not be permitted unless part of an overall pleasing architectural style.





21

The upper wall material should convey a sense of human scale and warmth, with a rural residential feeling. The upper wall material may differ from that of the lower wall, or be of the same material.

Upper wall may be surfaced in the following materials:
stone or stucco
concrete or stone tiles
wood shingles, wood siding or logs
cedar or redwood plywood painted or stained
hardwood ro other composite lap siding

Use of a variety of wall materials may lend to visual interest, but too many changes may make the wall visually unpleasing. The objective should be to create walls that are interesting, but do not compete with the surroundings. Walls may use more than one material, but should limit use to no more than three different materials

W	nd	ows

Windows may be constructed of vinyl, wood, or wood covered with color-fast vinyl or aluminum. Metal windows are discouraged, but they may be used with an approved finish.

•		-		٠		
1	1	σ	nt.	1	n	$\boldsymbol{\sigma}$
+	,	~	-11	4	_	т,

Exterior lighting fixtures should provide lighting for safety and protection, and shall not shine into neighbor's home. No bare bulbs or lamps are allowed, and all light fixtures should have appropriate shields or housing, preferably or indirect light source.

Major Goals:

Revegetation

While every new home in Aspen Ridge should seek to minimize the impact of construction on the existing landscape, some disturbance of the site is inevitable. Correcting damage done in the construction process will require revegetaion; and this should, to the greatest extent possible, recreate the earlier character of the site, using indigenous plants and trees native to the site. New plantings should blend in with the existing natural landscape so that several years hence, all traces of the disruption will have been disappeared.

Irrigation

Aspen Ridge should have the least possible impact on the water resource. As any valuable natural resource, water should not be used in a wasteful manner. Continuous irrigation in the dry months is to be discouraged, and the choice of planting material should make it possible, once the plant material is established, for such irrigation to be minimized.

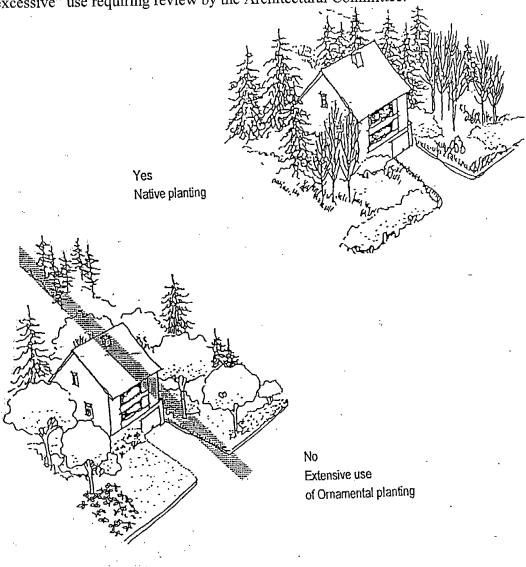
It is a goal of Aspen Ridge to maintain, enhance, and preserve the existing natural beauty of the area and the site integrity of the individual homesites, while allowing diversity in home and landscape design.

To reach this goal, extensive landscaping is not encouraged, yet landscaping must be performed and maintained in a way as to present a neat and pleasing appearance to all off-property views. Additionally, it is recognized that a number of home sites should be selectively trimed and cleared to establish better view corridors. Formal, regimented planting arrangements are strongly discouraged, shrubs, trees, grasses and other plant material should be arranged in informal, unaligned groupings rather than straight rows. All "formal" gasses or lawns shall generally be a minimum of ten (10) feet from a property line.

In order to integrate new and potentially more formal landscaping into the existing surroundings, new landscaping should transition from the new areas to the existing in three district zones: 1) the area adjacent to the buildings within the area of disturbance with may posses more intense and formal plant material, 2) a true "transition" zone blending the "native" plant material. This "natural" area is the most sensitive of the area, and wherever possible and practical border all roadways, property lines, wetlands, waterways, paths, open amenities, and other common areas.

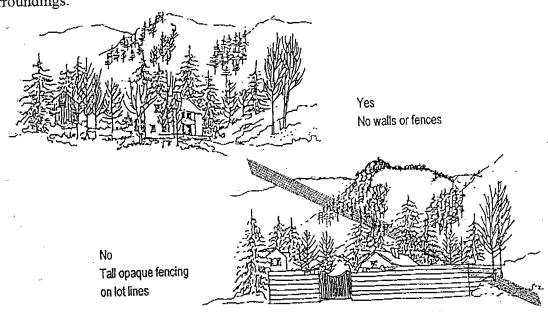
Sensitivity to, and respect for, the natural beauty and constraints of Aspen Ridge will help maintain this asset for the entire community.

Species which are native to the Aspen Ridge environment are found in Appendix B. In preparing a planting plan, it may be necessary to demonstrate that the species to be used are appropriate to the site. Preparation of the plans should take into account the seasonal diversity, wildlife support, irrigation requirements, and fire management of the plants selected. The use of ornamental plants should be done in the area of disturbance, close to the house. The use of turf is permissible; however it should be used in a limited fashion, with any "excessive" use requiring review by the Architectural Committee.

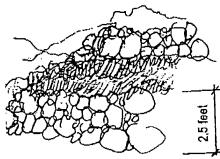


Walls and fences have only two acceptable uses at Aspen Ridge as retaining walls; and as privacy screens

Placement of walls and fences should respect the existing land forms, following existing contours. No lot line fencing is allowed. The design of these elements should be in scale and harmony with the building and their surroundings.



Retaining walls and privacy screens built adjacent to buildings should be design as part of the building in accordance with the architectural guidelines. Retaining walls that are separated from the buildings should be kept in scale with the overall design and may be stepped to limit the exposed height of the retaining wall. Generally the height of the walls should not exceed two and one half feet (2 ½') in height, and may be built from loose or mortared on-site stone, key-stone, or stone-faced concrete.



Unacceptable retaining wall and screen materials include exposed concrete,

concrete block, plywood, and brick.

Walls and screens not attached to the building should be low, unobtrusive, and built from wood to be part of an overall pleasing design. Privacy screens attached to buildings may be tall and opaque if of material and design matching the building.

Unacceptable fencing materials include chain link, plywood, painted materials, and picket fencing.

Entry identification fences and walls are discouraged. If allowed they must be designed in accordance with the architectural guidelines and overall site character.

Landscaping often includes outdoor structures (desk, patio, tellises, gazebos, pergolas, greenhouse, play equipment, basketball standards, equipment enclosures). These structures frequently detract from the overall appearance of the landscape by adding an element of disorder. All structures should be designed to work as extensions to the house designs rather than freestanding, separate elements, Freestanding elements should be avoided unless there is a compelling reason for such. But in both cases, ever effort must be made to give the entire lot a common befitting of Aspen Ridge.

All exterior items, including propane or utility tanks, compressors, meters, etc should be screened from street and neighbor's views. Vehicles (including snowmobiles, motorcycles, bikes, golf carts, autos, trucks, boats, etc.) must be visually protected from view in an enclosed structure designed to be compatible with the overall building design.

All outdoor structures should avoid the use of excessive ornamentation. Decks and trellises should be built of wood and left unpainted or stained unless approved by the Architectural Committee.

Site Furnishings								
·								
All exterior signage, lighting, snow poles, or other miscellaneous items on the site are subject to review by the Architectural Committee.								

APPENDIX "A"

DESIGN REVIEW APPLICATION & CHECK LIST

REVIEW PROCEDURES

The process of design review and approval is intended to be a procedure to assist and aid the homeowner in the design and construction of a home which is suitable to the Aspen Ridge environs and supportive of the overall design quality of the Aspen Ridge.

In order to minimize the design effort required of the home builder, the review is broken into two distinct portions: a preliminary submittal which is intended to provide initial Architectural Committee feedback regarding the compliance with the intent of the design guidelines, and a final, detailed submittal which should be the full development of the approved preliminary submittal. Both submittals shall be accompanied by a completed design review application form, a completed check list, and the appropriate design review fee.

Each submittal should be completed and submitted at least twenty-eight (28) days prior to any deadlines the owners may have regarding their own building schedule. A completed and approved preliminary submittal is required prior to submission of the final design review application. Failure to respond to an application within thirty (30) days of submission by Aspen Ridge shall constitute approval for such submission.

The applicant shall have the right to appeal any decision fo the architectural committee by filing a written appeal stating the nature of the appeal and th reasons for such. Any appeal must be filed in writing thirty (30) days fo the Architectural Committee's decision which shall be heard by the Board at their next regularly scheduled meeting. The board shall have the right to request additional information of the appellant should they so desire.

The Aspen Ridge design review does not take the place of, or preclude the requirement for, any other building permits which are necessary for governmental agencies.

DESIGN REVIEW FEE SCHEDLILE

Each application shall be accompanied by the appropriate design fee for each submission as follows:

Houses up to 2,500 s.f. in size:

Preliminary fee

\$100.00

Final fee

<u>\$350.00</u>

Total

\$450.00

Houses from 2,501 to 5,000 s.f. in size:

Preliminary fee

\$100.00

Final fee

<u>\$450.00</u>

Total

\$550.00

Houses larger than 5,001 s.f. in size:

Preliminary fee

\$100.00

Final fee

\$500.00

Total fee

\$600.00

The fee schedule shall be based upon size of the main structure with a garage. Separate outbuildings (if allowed) shall be submitted with the main building design whenever possible, although each building will be reviewed on an individual basis.

Block_____ Lot___ Applicant_____ Telephone_____ Address_____ Reviewed_____ Returned_____ Date____ Completed Check List 1. Completed Application/fee 2. Conceptual Site Plan- Three (3) copies 3. (1" = 20' - 0" minimum)Existing Site Feature (base supplied by AR) Setbacks/Coverage Topo- existing/proposed Neighboring structures New structures Preliminary Landscape Plan Preliminary Building Design -Three (3) copies 4. (1/8" = 1' - -0" minimum)Floor plan Elevations Average roof height Existing/proposed grades

PRELIMINARY DESIGN REVIEW CHECK LIST

Outline specifications

FINAL	DESIGN REVIEW CHECK LIST		
		cant	
		hone	
Date	SS Telepl Pre. Approv	Returned	
1.	Completed Check List		
2.	Completed Application/fee		
3.	Final Site Plan- Three (3) copies (1" = 20' - 0" minimum) Existing Site Feature (base supplied by Setbacks/Coverage Topo-existing/proposed Area of disturbance/access Staging area Drainage plan Neighboring structures New structures All decks, driveways, etc. Site lighting Landscape/revegetation plan/plant list		
4.	Final Building Design-Three (3) copies (1/8" = 1' - 0" minimum) Floor plans all decks, walks, etc. all secondary buildings Elevations all roof heights chimney caps windows & doors eave trim/details lighting Average roof height Building sections longitudinal transverse Existing/proposed grades Outline specifications exterior material samples		

APPENDIX "B" COMMON "FLORA" The following plant material (common name) is native tot eh Aspen Ridge area:

Trees

White Fir

Abies concolor

Rocky Mountain Maple

Acer glabrum

Thinleaf Alder

Alnus tenuifolia

Common Serviceberry

Amelanchier alnifolia

River Birch

Betula occidentalis

Mountain Mahogany

Cercoicarpus montanus

Englemann Spruce

Picea engelmannii

Grand Fir

Abies grandis

Black Cottonwood

Populus trichocarpa

Ponderosa Pine

Pinus ponderosa

Narrowleaf cottonwood Populus angustifolia

Quaking Aspen

Populus tremuloides

Douglas Fir

Pseudotsuga menziesii

Chokecherry

Prunus virginiana

Dwarf Mountain Ash

Sorbus scopulina

Subalpine Fir

Abies lasiocarpa

Cliffrose

Cowania mexicana

Tamarack

Larix occidentalis

Lodgepole Pine

Pinus contorla

Shrubs

Serviceberry

Amelanchier alnifolia

Dwarf Sagebrush

Artemisia arbuscula

Hoary Sagebrush

Artemisia cana

Creeping Oregon Grape

Mahonia repens

Snowberry

Symphoricarpis albus

Dwarf Mountain Mahogany

Cercocarpus intricatus/montanus

Redosier Dogwood

Cornus stolonifera

Rabbitbrush

Crysothemnus neuseosum

Prickly Gilia

Leptodactylon watsonii

Twinberry

Lonicera involucrata

Blueberry Elder

Sambucus glauca

Elderberry

Sambucus racemosa

Kinnikinnick

Arctostaphulos uva-ursi

Squawcarpet

Ceanothus prostratus

Mountain Lover

Pachistima myrsinites

Pink Spirea

Spiraea densiflora

Tufted Rockmat

Petrophutum caespitosum

Big Sagebrush

Artemisia tridentata

Bitterbrush

Purshia tridentata

Smooth Sumac

Rhus glabra

Golden Currant

Ribes aureum

Gooseberry

Ribes alpinum

Wild Rose

Rose woodsii

Wild Raseberry

Rubus idaeus

Willows

Salix spp.

Shrubby Cinquefoil

Potentilla fruiticosa

Snowbrush

Ceanathus velutinus

Dwarf Mountain Lover

Pachistima cambyi

Wildflowers and Forbs

Yarrow Archillea Fleabane Daisy Erigeron

Horsemint

Agastache

Wild Buckwheat

Eriogonum microthecum

Mountain Danelion Taraxacum Dog-tooth Violet Erythronium

Wild Onion Allium Wild Srawberry Fragaria vesca

Ragweed

Showy Gentian Frasera

Burdock

St. John's Wort

Scarlet Gilia Gilia

Columbine

Aquilegia

Wild Geranium

Geranium viscosissium

Milkweed Asclepias Gum Plant Grindelia

Asters Aster Sunflower Helianthus

Bird Rape Brassica rapa Cow Parsnip Heracleum

Indian Paint Brush Catstillejo

Wild Carrot Lomatium

Wild Iris

Maidenhair Fern

Hound's Togue Cynoglossum officinale Lupine Lupinus

Pink Bee Flower Cleome serrulata Yellow Sweet Clover Trifolium

Larkspur Delphinium Shortstyle Bluebells Mertensia Teasel

Dipsacus

Fireweed

Epilobium

Catnip

Nepeta

Wild Pholx

Pholx

Western Cone Flower

Rudbeckia occidentails

Mountain Buttercup

Rannuculus

Groundsel

Senecio integerimus

Stinging Nettles

Urica dioica

Vetch

Vicia americana

Heartleaf Arnica

American Hops

Humulus americanus

Yellow Mountain Violet

Viola

Bracken Fern

Pteridium aquilimum

Sulphur Flower Buckwheat

Eriogonum umbellatum

Camas

Camassia

Blue Flax

Mountain Bluebells

Mertensia

Watercress

Nasturtium

Penstemons

Penstemon

Plantain

Plantago purshii

Indian Tobacco

Rumex crispus

Stonecrop

Sedum debile

Meadow Rue

Thalictrun fendleri

Mullein

Verbascum

Goldeneye

Viguiera multiflora

Wild Hyacinth

Blue Violet

Viola

Mules Ears

Wyethia amplexi caulis

Western Clematis

Clematis ligusticifolia

Sego Lily

Calochortus

Perennial Sweet Pea

Lathyrus latifolius

Blazing Star

Linum

Bachelor Button Centaurea cyanus

Ox-eye daisy Chrysanthemum Leucanthemum

Iceland Poppy
Paperaver nudicaule

Mentzelia lindleyi

Painted Daisy Chrysanthemum cyanus

Balsamroot Balsamroot Macrophylla

GRASSES

Western Wheatgrass Agropyron smithii Fescue Festuca

Crested Wheatgrass Agropyron cristatum

Spike Fescue Leucopoa kingii

Smooth Brome Bromus inemis

Barley Hordeum brachyantherum

Mountain Brome Bromus carinatus

Foxtail

Basin Wildrye Elymus cinereus Alopecrus pratensis

Redtop

Agrostis alba

Witchgrass

Sedge

Needlegrass

Orchardgrass

Stipa columbiana

Dactylis glomerata

Wild Bluegrass Poa secunda

Big Bluegrass Poa ampla

APPENDIX "C"

HELPFUL HINTS

HELPFUL HINTS

Major Goals:

- Provide insight into the climatic issues which surround Aspen Ridge
- Provide suggestions to improve design quality and performance

In addition to the various design guidelines, the following design considerations are helpful in creating a successful residential project:

- Review of all appropriate codes and regulations
- Structural roof loading for 25 pound minimum snow load along with any eccentric snow loading due to wind and roof design
- Heating/Cooling system for roughly 10,000 degree days
- Proper ventilation of roof and basement
- Specification of air-entrained concrete (minimum 4,500 psi) for exposed flatwork
- Appropriately spaced expansion joints
- Consideration of "cold roof" construction
- Proper roof overhang to keep snow away from walls, windows, etc. as well as providing "scale"
- Proper snow shedding areas identified to protect pedestrians and vehicles
- Snow diverters and retainers should be considered and integrated into roofscape
- Stucco/plaster correctly specified for weather
- Proper sealing or painting of all exposed materials including concrete, stone, wood, etc.
- Roof insulation a minimum of R-30, wall insulation minimum of R-19, perimeter slab insulation minimum of R-12
- All exterior wall openings caulked or weather-stripped
- All windows double or triple insulated and specified for high altitude
- All lower walls (within 3 feet of finished grade) of material which will not rot or degrade due to freeze thaw and snow
- Entry doors protected from drifting, blowing or overhanging snow, preferably opening onto areas of sun
- Fireplace flue temperature sensor device and indicator light
- Fireplace glass doors and outside combustion air help in the efficiency of heating
- Chimney design to preclude smoke fumigation of

- home or site in down-wind conditions
- Landscaping respectful of the sun an views. Generally
 evergreens should be placed in the north and east
 sides of the house, and deciduous trees on the south
 and west.
- Design landscaping to respect others' view corridors and solar access.
- Design landscaping to respect wildfire management, with no woody shrubs planted as an understory to trees, and no woody brush planted next to or under eaves.
- Landscape material list should be referenced to the Appendix "B"- Common Flora

Instrument # 438307

VALLEY COUNTY, CASCADE, IDAHO
03-12-2021 13:22:16 No. of Pages: 5
Recorded for: MILLEMANN PEMBERTON & HOLM LLP
DOUGLAS A. MILLER Fee: \$22.00
Ex-Officio Recorder Deputy: AMF
Electronically Recorded by Simplifile

Instrument # 438195
VALLEY CLUNTY, CASCADE, IDAHO
03-09-2021 15:31:05 No. of Pages: 7
Recorded for MILLEMANN PEMBERTON & HOLM LLP
DOUGLAS A. MILLER Fee: \$28.00
Ex-Officio Recorder Deputy: AMF
Electronically Recorded by Simplifile

CORRECTED*

FIRST AMENDMENT TO

AMENDED AND RESTATED GENERAL DECLARATION OF COVENANTS, CONDITIONS, AND RESTRICTIONS FOR THE WILLOWS

*This Corrected First Amendment to Declaration is made to correct the legal descriptions & record of survey at Exhibits A & B.

THIS First Amendment To Amended And Restated General Declaration Of Covenants, Conditions, And Restrictions For The Willows is made to the Amended And Restated General Declaration Of Covenants, Conditions, And Restrictions For The Willows recorded with the Valley County, Idaho Recorder as Instrument No. 312596 ("Declaration").

The purpose of this First Amendment To Amended And Restated General Declaration Of Covenants, Conditions, And Restrictions For The Willows is to annex Parcel D and Parcel C, formerly known as Lot 8 and Lot 9, Ashton Ridge Ranch Subdivision Phase II, into the Willows, and to include the Owners of such Lots as Members of the TWLOA.

The Declaration is amended as follows:

- 1. Section 2.20, regarding the definition of a Lot, shall be deleted and replaced with the following:
 - **2.20** Lot. Each parcel of real property within The Willows, as reflected on a recorded Final Plat for such parcel, whether improved or unimproved, which may be independently owned and conveyed and which is intended for development, use, or occupancy as a single family residence; together with, Parcel D and Parcel C, legally described at **Exhibit A**, and depicted on the Record of Survey attached at **Exhibit B**, which Parcels were formerly known as Lot 8 and Lot 9, Ashton Ridge Ranch Subdivision Phase II. The term shall refer to the land, as well as any structures and improvements thereon.
- 2. Section 2.29, regarding the definition of The Willows, shall be deleted and replaced with the following:
 - 2.29 The Willows: The following real property in Valley County, Idaho:
 - (a) That certain real property which is the subject of the final plat for The Willows Phase I, recorded with the Valley County Idaho Recorder as Instrument No. 309322, as the same may be amended; and,
 - (b) That certain real property which is the subject of the final plat for The Willows Phase II, recorded with the Valley County Idaho Recorder as Instrument No. 313408, as the same may be amended; and,
 - (c) Parcel D and Parcel C, legally described at **Exhibit A**, and depicted on the Record of Survey attached at **Exhibit B**, which Parcels were formerly known as Lot 8 and Lot 9, Ashton Ridge Ranch Subdivision Phase II.
- 3. Except as modified herein, the terms and conditions set forth in the Declaration shall remain in full force and effect.

DESCRIPTION FOR ASHTON RIDGE RANCH PROPERTY BOUNDARY ADJUSTMENT SURVEY- PARCEL D

A PORTION OF LOT 8 ASHTON RIDGE RANCH SUBDIVISION, PHASE II AS FILED IN VALLEY COUNTY RECORDS, INSTRUMENT NO. 333470, LOCATED IN THE NORTHEAST 1/4 OF SECTION 12, TOWNSHIP 17 NORTH, RANGE 3 EAST OF THE BOISE MERIDIAN, SAID PARCEL BEING MORE PARTICULARLY DESCRIBED AS FOLLOWS:

COMMENCING AT AN ALUMINUM CAP MONUMENT MARKING THE CENTER 1/4 CORNER OF SAID SECTION 12; THENCE S 89°55'30" E 300.00 FEET ALONG THE SOUTH LINE OF SAID NE 1/4 AND THE SOUTHERLY BOUNDARY OF THE WILLOWS, PHASE II, AS FILED IN VALLEY COUNTY RECORDS, INSTRUMENT NO. 313108, TO THE SOUTHWEST CORNER OF LOT 9, SAID ASHTON RIDGE RANCH, PHASE II; THENCE N 0°07'56" E 289.40 FEET ALONG THE WESTERLY BOUNDARY OF SAID LOT 9 TO THE SOUTHWEST CORNER OF SAID LOT 8 ALSO SAID POINT BEING THE **POINT OF BEGINNING**:

THENCE ALONG THE BOUNDARY OF SAID LOT 8 THE FOLLOWING;

ALONG A CURVE TO THE RIGHT 192.20 FEET, SAID CURVE HAVING A RADIUS OF 430.00 FEET, A CENTRAL ANGLE OF 25°36'35", AND A CHORD WHICH BEARS N 12°51'22" E A DISTANCE OF 190.60 FEET TO A POINT OF TANGENCY TO A REVERSE CURVE;

THENCE ALONG A CURVE TO THE LEFT 277.14 FEET, SAID CURVE HAVING A RADIUS OF 400.00 FEET, A CENTRAL ANGLE OF 39°41'52", AND A CHORD WHICH BEARS N 5°48'44" E A DISTANCE OF 271.63 FEET TO A POINT OF TANGENCY;

THENCE N 14°02'12" W 174.02 FEET TO A POINT MARKING THE NORTHWEST CORNER OF SAID LOT 8;

THENCE N 90°00'00" E 397.01 FEET TO A POINT MARKING THE NORTHEAST CORNER OF SAID LOT 8;

THENCE S 18°27'51" W 497.56 FEET TO A POINT;

THENCE S 37°49'08" E 85.37 FEET TO A POINT MARKING THE SOUTHEAST CORNER OF PARCEL D COICIDING WITH THE NORTHEAST CORNER OF PARCEL C OF SAID SURVEY;

THENCE S 75°01'01" W 330.33 FEET TO THE POINT OF BEGINNING.

THIS PARCEL CONTAINS 3.819 ACRES, MORE OR LESS, BASED ON CALCULATIONS USING THE DOUBLE MERIDIAN DISTANCE METHOD.

BEARINGS HEREIN USED ARE BASED ON THE SOUTH LINE OF THE NE 1/4 OF SAID SECTION 12 BEARING N 89°55'30" W BETWEEN MONUMENTS MARKING THE EAST 1/4 CORNER AND THE CENTER 1/4 CORNER OF SECTION 12, T. 17 N., R. 3 E., B.M.



DEAN W. BRIGGS, P.L.S. 3619, 5999 W STATE ST. 'A', GARDEN CITY, ID 83703 208.344.9700

DESCRIPTION FOR ASHTON RIDGE RANCH PROPERTY BOUNDARY ADJUSTMENT SURVEY- PARCEL C

A PORTION OF LOT 9 ASHTON RIDGE RANCH SUBDIVISION, PHASE II AS FILED IN VALLEY COUNTY RECORDS, INSTRUMENT NO. 333470, LOCATED IN THE NORTHEAST 1/4 OF SECTION 12, TOWNSHIP 17 NORTH, RANGE 3 EAST OF THE BOISE MERIDIAN, SAID PARCEL BEING MORE PARTICULARLY DESCRIBED AS FOLLOWS:

COMMENCING AT AN ALUMINUM CAP MONUMENT MARKING THE CENTER 1/4 CORNER OF SAID SECTION 12; THENCE S 89°55'30" E 300.00 FEET ALONG THE SOUTH LINE OF SAID NE 1/4 AND THE SOUTHERLY BOUNDARY OF THE WILLOWS, PHASE II, AS FILED IN VALLEY COUNTY RECORDS, INSTRUMENT NO. 313108, TO THE SOUTHWEST CORNER OF LOT 9, SAID ASHTON RIDGE RANCH, PHASE II; ALSO SAID POINT BEING THE **POINT OF BEGINNING**:

THENCE ALONG THE BOUNDARY OF SAID LOT 9 THE FOLLOWING;

THENCE N 0°07'56" E 289.40 FEET TO A POINT MARKING THE NORTHWEST CORNER OF SAID LOT 9;

THENCE N 75°01'01" E 330.73 FEET TO A POINT MARKING THE NORTHWEST CORNER OF SAID PARCEL C COICIDING WITH THE SOUTHEAST CORNER OF PARCEL D OF SAID SURVEY;

THENCE S 37°49'08" E 162.69 FEET TO A POINT;

THENCE S 32°13'55" E 113.24 FEET TO A POINT;

THENCE S 22°10'28" E 163.40 FEET TO A POINT MARKING THE SOUTHEAST CORNER OF SAID LOT 9;

THENCE N 89°55'30" W 541.97 FEET TO THE POINT OF BEGINNING.

THIS PARCEL CONTAINS 3.536 ACRES, MORE OR LESS, BASED ON CALCULATIONS USING THE DOUBLE MERIDIAN DISTANCE METHOD.

BEARINGS HEREIN USED ARE BASED ON THE SOUTH LINE OF THE NE 1/4 OF SAID SECTION 12 BEARING N 89°55'30" W BETWEEN MONUMENTS MARKING THE EAST 1/4 CORNER AND THE CENTER 1/4 CORNER OF SECTION 12, T. 17 N., R. 3 E., B.M.

DEAN W. BRIGGS, P.L.S. 3619

3619

OF 10F CE

, 5999 W STATE ST. 'A', GARDEN CITY, ID 83703 208.344.9700

EXHIBIT B

Record of Survey of Parcel D and Parcel C (formerly known as Lot 8 and Lot 9, Ashton Ridge Ranch Subdivision Phase II)

